Council Meeting

Monday 14 December 2009

Table of Contents

Item	s Determined Under Delegated Authority by Council Committees	3847
Con	firmation of Minutes	3849
Leav	ve of Absence	3849
Apo	logies	3850
Dec	larations of Interest	3851
Petit	tions	3852
Susp	pension of Standing Orders	3853
Dev	elopment Control Committee	3855
R1	59-73 Cascade Street, Paddington – Demolition of existing building, remediation of the site & construction of five maisonette 1 bedroom units & five terrace style units, 1x4 bedroom unit & 4x3 bedroom units, carparking & storage area – 20/7/2009	
R2	1 Ray Avenue, Vaucluse - Section 96 Application – Proposed modification minor internal alterations to approved roof terrace – 31/8/2009	3909
R3	376-382 New South Head Road, Double Bay – New 150 seat cinema on the existing rooftop including new candy bar & amenities – 23/3/2009	3913
Urba	an Planning Committee	3915
R1	Kiaora Lands, Double Bay: Draft LEP and DCP	3915
R2	The Opportunity Sites and Section 62 Consultation for The Woollahra Principal Local Environmental Plan	3916
Mat	ter of Urgency	3917
Urba	an Planning Committee	3917
R1	The Opportunity Sites and Section 62 Consultation for the Woollahra Principal Local Environmental Plan	3917
Mat	ter of Urgency	3918
Con	nmunity & Environment Committee	3918
R1	Adoption of Alcohol-Free Zones for New Years Eve 2009	3918
Noti	ces of Motion	3919
Oue	stions Without Notice Tabled Answers	3921

Items Determined Under Delegated Authority by Council Committees

The following Items were determined under Delegated Authority. To see the delegated decisions of Council please refer to the individual Committee Meeting Minutes.

Corporate & Works Committee Meeting held on Monday 7 December 2009 - No Meeting

Development Control Committee Meeting held on Monday 7 December 2009

- D1 Confirmation of Minutes of Meeting held on 23 November 2009
- D2 DA130/2008 Part 2 156 Edgecliff Road, Woollahra Section 96 Application Proposed Modifications internal & external including the provision of substation kiosk 11/9/2009
- D3 DA848/2008 Part 2 1 Ray Avenue, Vaucluse Section 96 Application Proposed Modification minor internal alterations to approved roof terrace 31/8/2009 (See Item R2)
- D4 DA236/2009 7 Sheldon Place, Bellevue Hill Demolition of existing building, construction of new dwelling, pool, parking, landscaping & fences 20/5/2009
- D5 DA177/2009 12 Princes Avenue, Vaucluse Partial demolition of existing dwelling-house, erection of new dwelling-house, new swimming pool 17/4/2009
- D6 DA198/2009 1 Captain Pipers Road, Vaucluse Demolition of existing dwelling & ancillary structures, construction of new dwelling-house, swimming pool, site & landscaping works 6/10/2009
- D7 DA178/2009 3-5 Bellevue Road, Bellevue Hill Significant alterations & additions to existing mixed use building including a post office, dental surgery, 1x studio, 3x1 bedroom & 1x2 bedroom units 21/4/2009
- D8 DA682/2008 Part 2 594-596 New South Head Road, Rose Bay (Rose Bay Marina) & DA706/2008 Part 2 5 Wunulla Road, Piper Point (Point Piper Marina) Modifications increase in walkway widths 2/10/2009
- D9 DA95/2009 108 Wolseley Road, Point Piper Demolition of existing dwelling-house & construction of a new dwelling-house 4/3/2009
- D10 Register of Current Land and Environment Court Appeals for Development Applications
- D11 DA135/2009 376-382 New South Head Road, Double Bay New 150 seat cinema on the existing rooftop including new candy bar & amenities 23/3/2009 (See Item R3)
- D12 Review of Expenditure on Land & Environment Proceedings determined in the period 15 September 2008 to 14 September 2009

Urban Planning Committee Meeting held on Monday 30 November 2009

- D1 Confirmation of Minutes of Meeting held on 16 November 2009
- D2 Delivery Program 2009 to 2013 and Operational Plan 2009/10 (DPOP) Quarterly Progress Report September 2009 Goal (4) Sustainable Built Form

Community & Environment Committee Meeting held on Monday 30 November 2009

- D1 Confirmation of Minutes of Meeting held on 16 November 2009
- D2 Delivery Program 2009 to 2013 and Operational Plan 2009/10 (DPOP) Quarterly Progress Report September 2009 Goals (1) A Connected & Harmonious Community, (2) A Supported Community, (3) A Creative & Vibrant Community, (5) A Liveable Place, (7) Protecting Our Environment & (8) Sustainable Use of Resources
- D3 Minutes of Stormwater Management Working Party Meeting held on 20 October 2009
- D4 Public Art Advisory Committee Minutes
- D5 Cooper Park Liquidambars



Council Meeting

Minutes of the Meeting of Woollahra Municipal Council held at the Council Chambers, Double Bay, on Monday 14 December 2009 at 7.00pm.

Present: His Worship The Mayor, Councillor Andrew Petrie

Councillors Anthony Boskovitz

Sean Carmichael Peter Cavanagh Lucienne Edelman Nicola Grieve Chris Howe Susan Jarnason Greg Medcraft Ian Plater

Isabelle Shapiro David Shoebridge Susan Wynne Malcolm Young Toni Zeltzer

Staff: A Coker (Director – Planning & Development)

S Dunshea (Director – Corporate Services) W Hatton (Director – Technical Services)

G James (General Manager)

H Tola (Team Leader - Governance)

Also in Attendance: Nil

Confirmation of Minutes

(Edelman/Carmichael)

1/23 THAT the Minutes of the Council Meeting held on 30 November 2009 be taken as read and confirmed.

Adopted

Leave of Absence

Item No:

From: Councillor Greg Medcraft

Reason for Report: Seeking leave of absence for all meetings of the Council and its Committees

from Friday 29 January 2010 to Friday 5 February 2010 inclusive.

(Edelman/Carmichael)

That leave of absence for all meetings of the Council and its Committees be granted to Councillor Greg Medcraft for the period Friday 29 January 2010 to Friday 5 February 2010, inclusive.

Adopted

Item No:

From: Councillor Malcolm Young

Reason for Report: Seeking leave of absence for all meetings of the Council and its Committees

from Sunday 10 January 2010 to Sunday 31 January 2010, inclusive.

(Edelman/Carmichael)

3/23 That leave of absence for all meetings of the Council and its Committees be granted to Councillor Malcolm Young for the period Sunday 10 January 2010 to Sunday 31 January 2010, inclusive.

Adopted

Item No: 3

From: Councillor Isabelle Shapiro

Reason for Report: Seeking leave of absence for all meetings of the Council and its Committees

from Sunday 3 January 2010 to Sunday 24 January 2010, inclusive.

(Edelman/Carmichael)

That leave of absence for all meetings of the Council and its Committees be granted to Councillor Isabelle Shapiro for the period Sunday 3 January 2010 to Sunday 24 January 2010, inclusive.

Adopted

Item No: 4

From: Councillor Nicola Grieve

Reason for Report: Seeking leave of absence for all meetings of the Council and its Committees

from Sunday 10 January 2010 to Saturday 23 January 2010, inclusive.

(Edelman/Carmichael)

That leave of absence for all meetings of the Council and its Committees be granted to Councillor Nicola Grieve for the period Sunday 10 January 2010 to Saturday 23 January 2010, inclusive.

Adopted

Item No: 5

From: Councillor Susan Wynne

Reason for Report: Seeking leave of absence for all meetings of the Council and its Committees

from Monday 18 January 2010 to Wednesday 20 January 2010, inclusive.

(Edelman/Carmichael)

That leave of absence for all meetings of the Council and its Committees be granted to Councillor Susan Wynne for the period Monday 18 January 2010 to Wednesday 20 January 2010, inclusive.

Adopted

Apologies

Nil.

Declarations of Interest

The Mayor Councillor Petrie declared a Non Significant Non Pecuniary Interest in Item DCC R3 (376-382 New South Head Road, Double Bay) firstly as the applicant was a former Councillor on this Council and also he has been advised that a Company associated with the General Manager of the Company that owns the property, has previously donated to the Liberal Party. Councillor Petrie had never heard of the Company and does not believe it would affect his vote.

Councillor Shapiro declared a Non Significant Non Pecuniary in Item DCC R3 (376-382 New South Head Road, Double Bay) as she has been advised that a Company associated with the General Manager of the Company that owns the property, has previously donated to the Liberal Party. Councillor Shapiro had never heard of the Company and does not believe it would affect her vote.

Councillor Edelman declared a Non Significant Non Pecuniary Interest in Item DCC R3 (376-382 New South Head Road, Double Bay) as she has been advised that a Company associated with the General Manager of the Company that owns the property, has previously donated to the Liberal Party. Councillor Edelman had never heard of the Company and does not believe it would affect her vote.

Councillor Zeltzer declared a Non Significant Non Pecuniary Interest in Item DCC R3 (376-382 New South Head Road, Double Bay) as she has been advised that a Company associated with the General Manager of the Company that owns the property, has previously donated to the Liberal Party. Councillor Zeltzer had never heard of the Company and does not believe it would affect her vote.

Councillor Carmichael declared a Non Significant Non Pecuniary Interest in Item DCC R3 (376-382 New South Head Road, Double Bay) as he has been advised that a Company associated with the General Manager of the Company that owns the property, has previously donated to the Liberal Party. Councillor Carmichael had never heard of the Company and does not believe it would affect his vote.

Councillor Howe declared a Non Significant Non Pecuniary Interest in Item DCC R3 (376-382 New South Head Road, Double Bay) as he has been advised that a Company associated with the General Manager of the Company that owns the property, has previously donated to the Liberal Party. Councillor Howe had never heard of the Company and does not believe it would affect his vote.

Councillor Boskovitz declared a Non Significant Non Pecuniary Interest in Item DCC R3 (376-382 New South Head Road, Double Bay) as he has been advised that a Company associated with the General Manager of the Company that owns the property, has previously donated to the Liberal Party. Councillor Boskovitz had never heard of the Company and does not believe it would affect his vote.

Petitions

Petition No: 1

From: Cecile Hunt

Table by Councillor: Councillor Jarnason

File No: DA367/2009

The Petition was in terms, in part

We, the local residents, welcome new developments in Paddington but do not approve of any project that blatantly disregards the standards of our building codes by massively exceeding size, bulk and height restrictions, threatens the preservation of the heritage, character and legacy of the area and negatively compromises amenity of existing residents. This proposal must be deferred for re-evaluation or rejected if not scaled to acceptable size.

Motion moved by Councillor Jarnason Seconded by Councillor Grieve

7/23 That the petition be tabled and be taken into consideration this evening when Item R1 of the Development Control Committee - Development Application No. 367/2009 on land at 59–73 Cascade Street, Paddington is considered.

Adopted

Suspension of Standing Orders

(Grieve)

8/23 That Standing Orders be suspended to report to Council on the Sydney Coastal Council Group Meeting last week.

Adopted

The Mayor ruled Urgency and permitted the Suspension of Standing Orders.

Councillor Grieve advised that she attended the Sydney Coastal Council Group last Saturday, which Council is a member of, advising that Professor Tom gave a presentation on the report prepared by the House of Representatives and contributed to the issues. Subsequently a report has been released and the Sydney Coastal Council Group was quoted 22 times in the report. The Sydney Coastal Council Group was acknowledged as being such a good institution and the Federal Government is looking at rolling them out nation wide. Councillor Grieve advised that we will be the beneficiaries of all the reports. Professor Tom has also generously suggested that he would be very happy to make a presentation to the Councillors and/or at a public forum, to which details will be passed on to relevant staff.

(Wynne)

9/23 That Standing Orders be suspended to congratulate Council and HMAS Watsons on the very successful Carols by the Bay 2009.

Adopted

The Mayor ruled Urgency and permitted the Suspension of Standing Orders.

Councillor Wynne advised that she attended the HMAS Watsons Carols By The Bay on Saturday 5 December 2009, stating that the Mayor, Councillor Medcraft and Councillor Grieve were there. Councillor Wynne congratulated Council and HMAS Watsons for organising the HMAS Watsons Carols By The Bay 2009 stating that it was a great community event, a great night for everyone.

(Boskovitz)

10/23 That Standing Orders be suspended to advise the Council on the Chanukah celebrations being held on the 15 December 2009.

Adopted

The Mayor ruled Urgency and permitted the Suspension of Standing Orders.

Councillor Boskovitz advised that the Chanukah celebrations are being held on 15 December 2009 between 4pm to 9pm at the Steyne Park and welcomed everyone to attend.

(Edelman)

11/23 That Standing Orders be suspended to acknowledge the retirement of Warwick Hatton - Council's Director of Technical Services.

Adopted

The Mayor ruled Urgency and permitted the Suspension of Standing Orders.

Councillor Edelman acknowledged the retirement of Warwick Hatton, Council's Director of Technical Services, in December 2009. Councillor Edelman thanked and congratulated Warwick for his work and service to the Council and wished him well in the future.

(Zeltzer)

12/23 That Standing Orders be suspended to thank the Meals on Wheels volunteers.

Adopted

The Mayor ruled Urgency and permitted the Suspension of Standing Orders.

Councillor Zeltzer advised that she attended the meals on wheels function last week and acknowledged the hard work of the Meals on Wheels volunteers throughout the year. Councillor Zeltzer thanked the volunteers and Council for the continued support.

Development Control Committee

Items with Recommendations from the Committee Meeting of Monday 7 December 2009 **Submitted to the Council for Determination**

Item No: **R**1 Recommendation to Council

Subject: 59-73 Cascade Street, Paddington – Demolition of existing building,

> remediation of the site & construction of five maisonette 1 bedroom units & five terrace style units, 1x4 bedroom unit & 4x3 bedroom units,

carparking & storage area – 20/7/2009

Thomass Wong – Senior Assessment Officer **Author:**

File No: DA367/2009

Council resolved on 30th November 2009 that this matter be referred to the Council Meeting on 14th December 2009. **Reason for Report:**

Note: Late correspondence was tabled by Thomas Wong Council's Senior Assessment

Officer, GV & RC Brown, Rohan McJannet, Cecile Hunt, Adam & Janine Weir (2 pieces), Trevor & Esther Hayter (3 pieces), Clover Moore Member for Sydney and

Robyn Attuell of The Paddington Society.

Motion moved by Councillor Howe Seconded by Councillor Zeltzer

THAT the staff recommendation for approval of the application submitted to the Development Control Committee on 7 December 2009 be adopted, subject to Dilapidation Reports being prepared for the properties at 83, 85 and 87 Cascade Street, Paddington (amendment to condition D.2 Dilapidation Reports).

Amendment moved by Councillor Jarnason **Seconded by Councillor Medcraft**

THAT Development Application No.367/2009 be refused.

Amendment was put and lost.

Further Amendment was moved by Councillor Young Seconded by Councillor Shoebridge

THAT the staff recommendation for approval of the application submitted to the Development Control Committee on 7 December 2009 be adopted, subject to the following amendments:

- The depth of the top floor (one) be reduced to the depth of the top floor.
- Dilapidation Reports be prepared for the properties at 83, 85 and 87 Cascade Street, Paddington (amendment to condition D.2 Dilapidation Reports).
- That the overall height of the building be reduced by 1200mm.

Further Amendment was put and lost. Motion was put and carried.

(Howe/Zeltzer)

13/23 Resolved: Pursuant to Section 80(1) of the Environmental Planning and Assessment Act, 1979

THAT the Council, as the consent authority, grant development consent to Development Application No. 367/2009 for demolition of existing building; remediation of the site and construction of five maisonette 1-bedroom units and five terrace style units, one 4-bedroom unit and four 3-bedroom units, carparking and storage area on land at 59-73 Cascade Street. The proposal will involve amalgamation of the Torrens title lots and a strata subdivision in to 10 residential lots, subject to the following conditions:

A. General Conditions

A.1 Conditions

Consent is granted subject to the following conditions imposed pursuant to section 80 of the Environmental Planning & Assessment Act 1979 ("the *Act*") and the provisions of the Environmental Planning and Assessment Regulation 2000 ("the *Regulation*") such conditions being reasonable and relevant to the development as assessed pursuant to section 79C of the Act.

Standard Condition: A1

A.2 Definitions

Unless specified otherwise words have the same meaning as defined by the *Act*, the *Regulation* and the *Interpretation Act* 1987 as in force at the date of consent.

Applicant means the applicant for this Consent.

Approved Plans mean the plans endorsed by Council referenced by this consent as amended by conditions of this consent.

AS or AS/NZS means Australian Standard® or Australian/New Zealand Standard®, respectively, published by Standards Australia International Limited.

BCA means the Building Code of Australia as published by the Australian Building Codes Board as in force at the date of issue of any *Construction Certificate*.

Council means Woollahra Municipal Council

Court means the Land and Environment Court

Local native plants means species of native plant endemic to Sydney's eastern suburbs (see the brochure titled "Local Native Plants for Sydney's Eastern Suburbs published by the Southern Sydney Regional Organisation of Councils).

Stormwater Drainage System means all works, facilities and documentation relating to:

- The collection of stormwater,
- The retention of stormwater,
- The reuse of stormwater,
- The detention of stormwater,
- The controlled release of stormwater; and
- Connections to easements and public stormwater systems.

Owner means the owner of the *site* and successors in title to the *site*.

Owner Builder has the same meaning as in the Home Building Act 1989.

PCA means the *Principal Certifying Authority* under the *Act*.

Principal Contractor has the same meaning as in the *Act* or where a *principal contractor* has not been appointed by the *owner* of the land being developed *Principal Contractor* means the *owner* of the land being developed.

Professional Engineer has the same meaning as in the BCA.

Public Place has the same meaning as in the Local Government Act 1993.

Road has the same mean as in the Roads Act 1993.

SEE means the final version of the Statement of Environmental Effects lodged by the *Applicant*.

Site means the land being developed subject to this consent.

WLEP 1995 means Woollahra Local Environmental Plan 1995

Work for the purposes of this consent means:

- the use of land in connection with development,
- the subdivision of land,
- the erection of a building,
- the carrying out of any work,
- the use of any site crane, machine, article, material, or thing,
- the storage of waste, materials, site crane, machine, article, material, or thing,
- the demolition of a building,
- the piling, piering, cutting, boring, drilling, rock breaking, rock sawing or excavation of land,
- the delivery to or removal from the *site* of any machine, article, material, or thing, or
- the occupation of the *site* by any person unless authorised by an *occupation certificate*.

Note: Interpretation of Conditions - Where there is any need to obtain an interpretation of the intent of any condition this must be done in writing to Council and confirmed in writing by Council.

Standard Condition: A2

A.3 Approved Plans and supporting documents

Those with the benefit of this consent must carry out all work and maintain the use and works in accordance with the plans and supporting documents listed below as submitted by the Applicant and to which is affixed a Council stamp "Approved DA Plans" unless modified by any following condition. Where the plans relate to alterations or additions only those works shown in colour or highlighted are approved.

Reference	Description	Author/Drawn	Date(s)
2007772 5 /0729 A /DO/TT	A constitution Demonstra	A constitution of the constitution of	20 1-100
2007772.5/0728A/R0/TT	Acoustic Report	Acoustic Logic Consultancy	28 Jul 09
DA2-2001 (Issue D)	Level 01	Group GSA Pty Ltd	17/7/09
DA2-2002 (Issue D)	Level 02		17/7/09
DA2-2003 (Issue D)	Level 03		17/7/09
DA2-2004 (Issue D)	Level 04		17/7/09
DA2-2005 (Issue D)	Level 05		17/7009
DA2-2006 (Issue D)	Level Roof		17/7009
DA2-3001 (Issue D)	West & East Elevations		17/7/09
DA2-3002 (Issue D)	South & North Elevation		17/7/09
DA2-3101 (Issue D)	Section AA & BB		17/7/09
DA2-3102 (Issue D)	Section CC & DD		17/7/09
DA2-3103 (Issue D)	Section EE & FF		17/7/09
DA2-1700 (Issue D)	Finishes Board		17/7/09
172097M_02	BASIX Certificate	Department of Planning	28 Sept 09
Sheet 1 of 5 sheets	Strata Plan	Robert Gordon Harrison	3/8/09
Sheet 2 of 5 sheets		(Surveyor's Ref: 30360 MS)	
Sheet 3 of 5 sheets			
Sheet 4 of 5 sheets			
Sheet 5 of 5 sheets			
E21593K-RPT2.3	Stage 2 - Detailed	Environmental Investigation	Jul 09
	Environmental Site Assessment	Services (EIS)	
	Report		
21593Zrpt2	Geotechnical Report	Jeffery and Katauskas P/L	03/12/07
29022_DA01 &	Landscape Plan	Aspect Studios	15 Jul 09
29022_DA02	_		
Dwg No SW-00 to 04	Stormwater disposal concept	Harris Page & Assoc	16.07.09
Rev A	plan		
No reference	Traffic Statement	Transport and Traffic Planning	12 May 08
		Associates	& 1 Oct 08
Ref:A08272/af	Flooding Report	Henry & Hymas P/L	1 Sept 09
Dwg No SW-02 Rev C	Flood Study plan	Harris Page & Assoc	1 Sept 09

Note: Warning to Accredited Certifiers – You should always insist on sighting the original Council stamped approved plans. You should not rely solely upon the plan reference numbers in this condition. Should the applicant not be able to provide you with the original copy Council will provide you with access to its files so you may review our original copy of the approved plan.

Note: These plans and supporting documentation may be subject to conditions imposed under section 80A(1)(g) of the *Act* modifying or amending the development (refer to conditions which must be satisfied prior to the issue of any *Construction Certificate*.)

Standard Condition: A5

A.4 Ancillary Aspect of the Development (s80A(2) of the Act)

The owner must procure the repair, replacement or rebuilding of all road pavement, kerb, gutter, footway, footpaths adjoining the site or damaged as a result of work under this consent or as a consequence of work under this consent. Such work must be undertaken to Council's satisfaction in accordance with Council's "Specification for Roadworks, Drainage and Miscellaneous Works" dated January 2003 unless expressly provided otherwise by these conditions at the *owner's* expense.

Note: This condition does not affect the *principal contractor's* or any sub-contractors obligations to protect and preserve public infrastructure from damage or affect their liability for any damage that occurs. Standard Condition: A8

A.5 Prescribed Conditions

Prescribed conditions in force under the Act and Regulation must be complied with.

Note: It is the responsibility of those acting with the benefit of this consent to comply with all prescribed conditions under the *Act* and the *Regulation*. Free access can be obtained to all NSW legislation at www.legislation.nsw.gov.au
Standard Condition: A30

B. Conditions which must be satisfied prior to the demolition of any building or construction

B.1 Construction Certificate required prior to any demolition

Where demolition is associated with an altered portion of, or an extension to an existing building the demolition of any part of a building is "commencement of erection of building" pursuant to section 81A(2) of the Act. In such circumstance all conditions in Part C and Part D of this consent must be satisfied prior to any demolition work. This includes, but is not limited to, the issue of a Construction Certificate, appointment of a PCA and Notice of Commencement under the Act.

Note: See Over our Dead Body Society Inc v Byron Bay Community Association Inc [2001] NSWLEC 125. Standard Condition: B1

B.2 Recording of buildings with little or no heritage significance that are to be demolished:

A photographic archival record of the building and landscape elements to be demolished is to be submitted prior to the commencement of demolition work and prior to the issue of a Construction certificate.

The photographic archival recording is to be bound in an A4 format and is to include the following:

- a) Site plan at a scale of 1:200 (or 1:500 if appropriate) of all structures and major landscape elements including their relationship to the street and adjoining properties.
- b) Postcard sized photographs of:
 - each elevation,
 - each structure and landscape feature;
 - views to the subject property from each street and laneway or public space.

Each photograph to be mounted, labelled and cross-referenced in accordance with recognised archival recording practice.

One original coloured photographic set and a coloured photocopy are to be submitted to the satisfaction of Council prior to the commencement of demolition work and prior to the issue of a construction certificate. The original will be retained by Council and the coloured photocopy will be provided to the Woollahra Local History Library

Standard Condition: B4

B.3 Establishment of Tree Protection Zones

To limit the potential for damage to trees to be retained, Tree Protection Zones are to be established around all trees to be retained on site. The Tree Protection Zones are to comply with the following requirements;

a) Tree Protection Zone areas

Council Reference No:	Species	Location	Radius from Trunk (metres)*
19A	Flindersia australis Crow's Ash	Council verge – Cascade St north	2m
19B	Flindersia australis Crow's Ash	Council verge – Cascade St centre	2m
19C	Buckinghamia celsissima Ivory Curl Flower	Council verge – Cascade St south	1m
21	Eucalyptus robusta Swamp Mahogany	Rear – South east corner	2m

Note: Where this condition relates to street trees and the fence cannot be placed at the specified radius, the fencing is to be positioned so that the entire verge (nature strip) area in front of the subject property, excluding existing driveways and footpaths, is protected.

b) Tree Protection Zones are to be fenced with a 1.8 metre high chainmesh or weldmesh fence to minimise disturbance to existing ground conditions. The area within the fence must be mulched, to a depth of 75mm, irrigated and maintained for the duration of the construction works (Figure 1).



Figure 1. A typical example of chainmesh fencing and signage to be installed as fencing for tree protection zones.

c) Trunk protection, to a maximum height permitted by the first branches, is to be installed around the trunks of the trees listed in the table below;

Council Reference No:	Species	Location
19A	Flindersia australis Crow's Ash	Council verge – Cascade St north
19B	Flindersia australis Crow's Ash	Council verge – Cascade St centre
21	Eucalyptus robusta Swamp Mahogany	Rear – South east corner

A padding material eg. Hessian or thick carpet underlay is to be wrapt around the trunk first. Harwood planks, 50x100mm and to the maximum possible length, are to be placed over the padding and around the trunk of the tree at 150mm centres. These planks are to be secured in place by 8 gauge wire at 300mm spacing (see Figure 2).



Figure 2. A typical example of trunk protection to be installed

- d) A sign must be erected on each side of the fence indicating the existence of a Tree Protection Zone and providing the contact details of the site Arborist.
- e) Existing soil levels must be maintained within Tree Protection Zones. Where excavation is undertaken adjacent such an area, the edge of the excavation must be stabilised, until such time as permanent measures are installed (eg. retaining wall etc) to prevent erosion within the Tree Protection Zone.
- f) Sediment control measures are to be installed around all Tree Protection Zones to protect the existing soil levels.
- g) The storage of materials, stockpiling, siting of works sheds, preparation of mixes, cleaning of tools or equipment is not permitted within Tree Protection Zones.

Site personnel must be made aware of all Tree Protection requirements, measures and any actions that constitute a breach of the Conditions of Development Consent with regard to tree protection on site during their site induction.

Standard Condition: B5

C. Conditions which must be satisfied prior to the issue of any construction certificate

C.1 Modification of details of the development (s80A(1)(g) of the Act)

The *approved plans* and the *Construction Certificate* plans and specification, required to be submitted to the *Certifying Authority* pursuant to clause 139 of the *Regulation*, must detail the following amendments:

- a) The existing rock face on the Sutherland Avenue boundary must be protected during construction. The southern boundary walls of the development must be independent of the rock face.
- b) The glazing surrounding the pool of Unit 1 at Level 2 shall be translucent to a minimum height of 1.7m measured from the finished floor level.
- c) The proposed strata plan on Level 1 shall be amended so that the 5 single car parking spaces along the internal driveway is allocated to the 5 maisonette unit (i.e. PT .6 to PT.10, inclusive) accordingly.
- d) All solar panels must be laid flat with the roof on which they are located.
- e) The driveway is to have splays on all three vehicle access points. The dimensions of the splay are to be 2.0m X 2.0m
- f) The junction pit located on Roylston Lane and the corner of Hampden Street is to be reconstructed.
- g) The overhead cabling is to be placed underground for the length of the development and the light poles relocated (possibly to the boundaries) in Roylson Lane

Note: The effect of this condition is that it requires design changes and/or further information to be provided with the *Construction Certificate* drawings and specifications to address specific issues identified during assessment under section 79C of the *Act*.

Note: Clause 146 of the *Regulation* prohibits the issue of any *Construction Certificate* subject to this condition unless the *Certifying Authority* is satisfied that the condition has been complied with.

Note: Clause 145 of the *Regulation* prohibits the issue of any *Construction Certificate* that is inconsistent with this consent.

Standard Condition: C4

C.2 Payment of Security, Levies and Fees (S80A(6) & S94 of the Act, Section 608 of the Local Government Act 1993)

The certifying authority must not issue any *Part 4A Certificate* until provided with the original receipt(s) for the payment of all of the following levy, security, contributions, and fees prior to the issue of a *construction certificate*, *subdivision certificate* or occupation *certificate*, as will apply.

Description	Amount	Indexed	Council Fee Code	
LONG SERVICE LEVY				
under Building and Construction	n Industry Long Service Pay	yments Act 198	36	
Long Service Levy	Contact LSL			
http://www.lspc.nsw.gov.au/levy information/	Corporation or use	No		
?levy_information/levy_calculator.stm	online calculator			
	SECURITY			
under section 80A(6) of the Envi	ronmental Planning and Ass	essment Act 19	979	
Property Damage Security Deposit -making				
good any damage caused to any property of	\$142,000	No	T115	
the Council				
Tree Damage Security Deposit – making	\$5,007	Ma	T114	
good any damage caused to any public tree	\$5,007	No	T114	
Infrastructure Works Bond – remedying				
any defects in any public work that arise	\$115,000	No	T113	
within 6 months after the work is completed				
DEVELOPMENT LEVY				
under Woollahra Section 94A Development Contributions Plan 2005				
This plan may be inspected at Woollahra Council or downloaded at www.woollahra.nsw.gov.au .				
Development Levy (Section 94A)	\$70,000	Yes,	TO (
* ` ` ′	+ Index Amount	quarterly	T96	

INSPECTION FEES under Section 608 of the Local Government Act 1993			
Public Tree Management Inspection Fee	\$166	No	T45
Public Road/Footpath Infrastructure Inspection Fee	\$394	No	
Security Administration Fee	\$175	No	T16
FOTAL SECURITY, CONTRIBUTIONS, \$332,742 plus any relevant indexed amounts and long service levy			ants and long

Building and Construction Industry Long Service Payment

The Long Service Levy under Section 34 of the *Building and Construction Industry Long Service Payment Act*, 1986, must be paid and proof of payment provided to the *Certifying Authority* prior to the issue of any *Construction Certificate*. The Levy can be paid directly to the Long Services Payments Corporation or to Council. Further information can be obtained from the Long Service Payments Corporation's website http://www.lspc.nsw.gov.au/ or the Long Service Payments Corporation on 13 14 41.

How must the payments be made?

Payments must be made by:

- Cash deposit with Council,
- Credit card payment with Council, or
- Bank cheque made payable to Woollahra Municipal Council.

The payment of a security may be made by a bank guarantee where:

- The guarantee is by an Australian bank for the amount of the total outstanding contribution;
- The bank unconditionally agrees to pay the guaranteed sum to the Council on written request by Council on completion of the development or no earlier than 12 months from the provision of the guarantee whichever occurs first [NOTE: a time limited bank guarantee or a bank guarantee with an expiry date is not acceptable];
- The bank agrees to pay the guaranteed sum without reference to the applicant or landowner or other person who provided the guarantee and without regard to any dispute, controversy, issue or other matter relating to the development consent or the carrying out of development in accordance with the development consent;
- The bank guarantee is lodged with the Council prior to the issue of the construction certificate; and
- The bank's obligations are discharged when payment to the Council is made in accordance with the guarantee or when Council notifies the bank in writing that the guarantee is no longer required.

How will the section 94A levy be indexed?

To ensure that the value the development levy is not eroded over time by increases in costs, the proposed cost of carrying out development (from which the development levy is calculated) will be indexed either annually or quarterly (see table above). Clause 3.13 of the Woollahra Section 94A Development Contributions Plan 2005 sets out the formula and index to be used in adjusting the s.94A levy.

Do you need HELP indexing the levy?

Please contact our customer service officers. Failure to correctly calculate the adjusted the development levy will delay the issue of any Part 4A Certificate and could void any Part 4A Certificate (construction certificate, subdivision certificate, or occupation certificate).

Deferred periodic payment of section 94A levy under the Woollahra Section 94A Development Contributions Plan 2005

Where the applicant makes a written request supported by reasons for payment of the section 94A levy other than as required by clause 3.9, the Council may accept deferred or periodic payment. The decision to accept a deferred or periodic payment is at the sole discretion of the Council, which will consider:

- The reasons given;
- Whether any prejudice will be caused to the community deriving benefit from the public facilities;
- Whether any prejudice will be caused to the efficacy and operation of this plan; and
- Whether the provision of public facilities in accordance with the adopted works schedule will be adversely affected.

Council may, as a condition of accepting deferred or periodic payment, require the provision of a bank guarantee where:

- The guarantee is by an Australian bank for the amount of the total outstanding contribution;
- The bank unconditionally agrees to pay the guaranteed sum to the Council on written request by Council on completion of the development or no earlier than 12 months from the provision of the guarantee whichever occurs first [NOTE: a time limited bank guarantee or a bank guarantee with an expiry date is not acceptable];
- The bank agrees to pay the guaranteed sum without reference to the applicant or landowner or other person who provided the guarantee and without regard to any dispute, controversy, issue or other matter relating to the development consent or the carrying out of development in accordance with the development consent;
- The bank guarantee is lodged with the Council prior to the issue of the construction certificate; and
- The bank's obligations are discharged when payment to the Council is made in accordance with the guarantee or when Council notifies the bank in writing that the guarantee is no longer required.

Any deferred or outstanding component of the section 94A levy will be adjusted in accordance with clause 3.13 of the plan. The applicant will be required to pay any charges associated with establishing or operating the bank guarantee. Council will not cancel the bank guarantee until the outstanding contribution as indexed and any accrued charges are paid.

Standard Condition: C5

C.3 BASIX commitments

The *applicant* must submit to the *Certifying Authority BASIX Certificate* No. <172097M_02> with any application for a *Construction Certificate*.

Note: Where there is any proposed change in the BASIX commitments the applicant must submit of a new *BASIX Certificate* to the *Certifying Authority* and Council. If any proposed change in the BASIX commitments are inconsistent with development consent (See: Clauses 145 and 146 of the *Regulation*) the applicant will be required to submit an amended development application to *Council* pursuant to section 96 of the Act.

All commitments in the *BASIX Certificate* must be shown on the *Construction Certificate* plans and specifications prior to the issue of any *Construction Certificate*.

Note: Clause 145(1)(a1) of the *Environmental Planning & Assessment Regulation* 2000 provides: "A certifying authority must not issue a construction certificate for building work unless it is satisfied of the following matters: (a1) that the plans and specifications for the building include such matters as each relevant BASIX certificate requires,"

Standard Condition: C7

C.4 Road and Public Domain Works

A separate application under Section 138 of the *Roads Act* 1993 is to be made to, and approved by Council prior to the issuing of a Construction Certificate for the following infrastructure works, which must be carried out at the applicant's expense:

Detailed plans and specifications of the following works (including but not limited to structures, road works, driveway crossings, footpaths and stormwater drainage) within existing roads, must be submitted to <u>Council's Development Engineer</u> and approved by Council under the Roads Act 1993, before the issue of any Construction Certificate.

Roylston Lane

Road & Footpath

- The residential carpark driveway crossing is to be 5m wide with a kerb section separating the visitors northern vehicle crossing which is to be 7.5m wide
- Removal of all driveway crossings and kerb laybacks which are unused and will be no longer required and construction of kerb and gutter
- Construction of new kerb and gutter from the residential driveway to the existing rock cliff face
- Reinstatement of footpath, kerb and gutter to match existing.
- Reconstruction of the road pavement (for the width of the drainage pipeline) and the K&G which are to be reconstructed in accordance with Council's standard drawing RF3

Drainage

- Construction of a standard gully pit in the kerb fronting the subject site in accordance with Council's Standard "Grated Gully Pit with extended Kerb Inlet" drawing DR1.
- Construction of approximately 56m of 375mm RCP in-ground drainage line under the kerb and gutter at standard depth. The line must connect the new gully pit to the existing Council pit located downstream at Roylston Lane and the corner of Hampden Street.
- The junction pit located on Roylston Lane and the corner of Hampden Street is to be reconstructed
- The developer shall be responsible for carrying out any service investigations to allow a gravity connection.

Bond

- A bond of \$115,000 will be used as security to ensure the satisfactory completion of the infrastructure works. The security or bank guarantee must be the original and not have an expiry date.
- Council may use all or part of the Infrastructure Bond as well as the Property Damage Security Deposit to meet the cost of removing or completing the works if they do not meet Council's requirements.
- The Deposit/Bond will not be released until Council has inspected the site and is satisfied that the Works have been completed in accordance with Council approved drawings and to Council requirements

Overhead Power/Street Lighting – The overhead cabling is to be placed underground for the length of the development and the light poles relocated (possibly to the boundaries)

Note: To ensure that this work is completed to Council's satisfaction, this consent by separate condition, may impose one or more Infrastructure Works Bonds.

Note: Four (4) weeks is to be allowed for the *Roads Act* assessment

Note: *Road* has the same meaning as in the *Roads Act* 1993.

Note: The intent of this condition is that the design of the road, footpaths, driveway crossings and public stormwater drainage works must be detailed and approved prior to the issue of any *Construction Certificate*. Changes in levels may arise from the detailed design of buildings, road, footpath, driveway crossing grades and stormwater. Changes required under *Road Act* 1993 approvals may necessitate design and levels changes under this consent. This may in turn require the applicant to seek to amend this consent.

Note: See condition in *Section K. Advisings* of this Consent titled *Roads Act Application*. Standard Condition: C13

C.5 Waste Storage - Residential Units (more than four units)

The *Construction Certificate* plans and specifications required by clause 139 of the Regulation, must include detailed plans and specifications must make provision for:

- a) The storage of waste and recycling bins behind the building line or within non-habitable areas of the building as close as possible to the service road collection point,
- b) A path for wheeling bins between the waste and recycling storage area and the collection point free of steps and kerbs and having a maximum grade of 1:8.

 Standard Condition: C17

C.6 Utility Services Generally

The *Construction Certificate* plans and specifications, required by clause 139 of the *Regulation*, must demonstrate that all utility services (telecommunications, electricity, gas, water and waste water) will be provided underground. All service ducts, pipes and conduits must be provided within the fabric of the building (excluding stormwater down pipes).

Where telecommunications and electricity are provided from existing poles in the road they must, in accordance with the relevant suppliers' requirements, be carried to the site underground directly to the main switch board within the fabric of the building.

Note: Where adequate provision has not been made for an electrical sub-station within the building, this may necessitate the lodgement of an application to amend this consent under section 96 of the Act to detail the location, landscape/streetscape impacts and compliance with AS2890 as applicable.

The location of service poles and substations required by the relevant suppliers must be shown upon the plans submitted with any *Construction Certificate* application together with a letter from each relevant supplier setting out their requirements.

Proposed water pipes, waste pipes, stack work, duct work, mechanical ventilation plant and the like must be located within the building unless expressly shown upon the approved DA plans. Details confirming compliance with this condition must be shown on the *Construction Certificate* plans and/or detailed within the *Construction Certificate* specifications. Required external vents or vent pipes on the roof or above the eaves must be shown on the *Construction Certificate* plans.

Note: The intent of this condition is that the design quality of the development must not be compromised by cables, pipes, conduits, ducts, plant, equipment, electricity substations or the like placed such that they are visible from any adjoining public place. They must be contained within the building unless shown otherwise by the approved development consent plans.

The Construction Certificate plans and specifications, required to be submitted to the Certifying Authority pursuant to clause 139 of the Regulation, must detail the replacement of all private sewer pipes between all sanitary fixtures and Sydney Waters sewer main where they are not found by inspection to be UPVC or copper with continuously welded joints.

Note: This condition has been imposed to ensure that where private sewer pipes are old, may leak or may be subject to root invasion (whether from existing or proposed private or public landscaping) that existing cast iron, concrete, earthenware or terracotta pipes be replaced with new UPVC or copper continuously welded pipes between all sanitary fixtures and Sydney Waters sewer main, such that clause 25(1) of WLEP 1995 be satisfied. Further, leaking sewer pipes are a potential source of water pollution, unsafe and unhealthy conditions which must be remedied in the public interest Standard Condition: C20

C.7 Soil and Water Management Plan – Submission & Approval

The *principal contractor* or *owner builder* must submit to the *Certifying Authority* a soil and water management plan complying with:

- a. "Do it Right On Site, Soil and Water Management for the Construction Industry" published by the Southern Sydney Regional Organisation of Councils, 2001; and
- b. "Managing Urban Stormwater Soils and Construction" published by the NSW Department of Housing 4th Edition" ('The Blue Book').

Where there is any conflict *The Blue Book* takes precedence. The *Certifying Authority* must be satisfied that the soil and water management plan complies with the publications above prior to issuing any *Construction Certificate*.

Note: This condition has been imposed to eliminate potential water pollution and dust nuisance.

Note: The International Erosion Control Association – Australasia http://www.austieca.com.au/ lists consultant experts who can assist in ensuring compliance with this condition. Where erosion and sedimentation plans are required for larger projects it is recommended that expert consultants produce these plans.

Note: The "*Do it Right On Site, Soil and Water Management for the Construction Industry*" publications can be down loaded free of charge from http://www.woollahra.nsw.gov.au/.

Note: Pursuant to clause 161(1)(a)(5) of the *Regulation* an *Accredited Certifier* may satisfied as to this matter. Standard Condition: C25

C.8 Structural Adequacy of Existing Supporting Structures

A certificate from a *professional engineer* (Structural Engineer), certifying the adequacy of the existing supporting structure to support the additional loads proposed to be imposed by the development, must be submitted with the *Construction Certificate* application.

Note: This condition is imposed to ensure that the existing structure is able to support the additional loads proposed.

Standard Condition: C35

C.9 Professional Engineering Details

The *Construction Certificate* plans and specifications, required by clause 139 of the Regulation, must include detailed *professional engineering* plans and/or specifications for all structural, electrical, hydraulic, hydro-geological, geotechnical, mechanical and civil work complying with this consent, approved plans, the statement of environmental effects and supporting documentation.

Detailed professional engineering plans and/or specifications must be submitted to the *Certifying Authority* with the application for any *Construction Certificate*.

Note: This does not affect the right of the developer to seek staged Construction Certificates. Standard Condition: C36

C.10 Geotechnical and Hydrogeological Design, Certification & Monitoring

The Construction Certificate plans and specification required to be submitted to the Certifying Authority pursuant to clause 139 of the Regulation must be accompanied by a Geotechnical / Hydrogeological Monitoring Program together with civil and structural engineering details for foundation retaining walls, footings, basement tanking, and subsoil drainage systems, as applicable, prepared by a professional engineer, who is suitably qualified and experienced in geotechnical and hydrogeological engineering. These details must be certified by the professional engineer to:

- a) Provide appropriate support and retention to ensure there will be no ground settlement or movement, during excavation or after construction, sufficient to cause an adverse impact on adjoining property or public infrastructure.
- b) Provide appropriate support and retention to ensure there will be no adverse impact on surrounding property or infrastructure as a result of changes in local hydrogeology (behaviour of groundwater).
- c) Provide foundation tanking prior to excavation such that any temporary changes to the groundwater level, during construction, will be kept within the historical range of natural groundwater fluctuations. Where the historical range of natural groundwater fluctuations is unknown, the design must demonstrate that changes in the level of the natural water table, due to construction, will not exceed 0.3m at any time.
- d) Provide tanking of all below ground structures to prevent the entry of all ground water such that they are fully tanked and no on-going dewatering of the site is required.
- e) Provide a Geotechnical and Hydrogeological Monitoring Program that:
 - Will detect any settlement associated with temporary and permanent works and structures;
 - Will detect deflection or movement of temporary and permanent retaining structures (foundation walls, shoring bracing or the like);
 - Will detect vibration in accordance with AS 2187.2-1993 Appendix J including acceptable velocity of vibration (peak particle velocity);
 - Will detect groundwater changes calibrated against natural groundwater variations;
 - Details the location and type of monitoring systems to be utilised;
 - Details the preset acceptable limits for peak particle velocity and ground water fluctuations;
 - Details recommended hold points to allow for the inspection and certification of geotechnical and hydro-geological measures by the professional engineer; and;
 - Details a contingency plan. Standard Condition: C40

C.11 Ground Anchors

This development consent does <u>NOT</u> give approval to works or structures over, on or under public roads or footpaths excluding minor works subject to separate Road Opening Permit.

The use of permanent ground anchors under Council land is not permitted.

Temporary ground anchors may be permitted, in accordance with Council's "Rock Anchor Policy", where alternative methods of stabilisation would not be practicable or viable, and where there would be benefits in terms of reduced community impact due to a shorter construction period, reduced disruption to pedestrian and vehicular traffic on adjacent public roads, and a safer working environment.

If temporary ground anchors under Council land are proposed, a separate application, including payment of fees, must be made to Council under Section 138 of the *Roads Act* 1993. Application forms and Council's "Rock Anchor Policy" are available from Councils web-site http://www.woollahra.nsw.gov.au. Approval may be granted subject to conditions of consent. Four weeks should be allowed for assessment.

Note: To ensure that this work is completed to Council's satisfaction, this consent by separate condition, may impose one or more Infrastructure Works Bonds.

Note: Road has the same meaning as in the Roads Act 1993.

Note: Clause 20 of the *Roads (General) Regulation 2000* prohibits excavation in the vicinity of roads as follows: "**Excavations adjacent to road** - A person must not excavate land in the vicinity of a road if the excavation is capable of causing damage to the road (such as by way of subsidence) or to any work or structure on the road." Separate approval is required under the Roads Act 1993 for any underpinning, shoring, soil anchoring (temporary)) or the like within or under any road. Council will not give approval to permanent underpinning, shoring, soil anchoring within or under any road. Standard Condition: C41

C.12 Bicycle, Car and Commercial Parking Details

The *Construction Certificate* plans and specifications required by clause 139 of the Regulation, must include detailed plans and specifications for all bicycle, car and commercial vehicle parking in compliance with AS2890.3:1993 *Parking Facilities - Bicycle Parking Facilities*, AS/NZS 2890.1:2004: *Parking Facilities - Off-Street Car Parking* and AS 2890.2:2002 – *Off-Street Parking: Commercial Vehicle Facilities* respectively. The driveway levels on Roylston Lane are to be amended as follows

- The double parking area for Units 2 to 5 are to a clear width of 5.4m
- The existing footpath level and grade at the street alignment of the property must be maintained.
- The internal garage floor slab is to be adjusted on private property to match the existing street alignment levels.
- Any adjustments required between the garage slab and the street levels are to be carried out internally on private property. The driveway levels are to comply with AS2890.1 and Council's Standard Drawing RF2.
- Where a vehicular entrance is proposed in conjunction with a fence of height greater than 1.2m, a 45° splay or its equivalent is provided either side (as applicable) of the entrance to ensure driver and pedestrian vision. The splay is to have minimum dimensions of 2.0m by 2.0m (For example see WRDCP Section C5.4.8 (Figure 5.4.2)).
- Visitor parking Should a garage door be used at the entrance of the visitor parking then an intercom system and all necessary signage must be provided to inform and enable visitors to use the designated visitor spaces inside the car park. The visitor spaces must be clearly signposted in the car park and notification of their existence and location must be provided at the property entrance.

Access levels and grades must comply with access levels and grade required by Council under the *Roads Act* 1993. The existing footpath crossing grades and footpath levels at the road boundary must be maintained unless varied by an approval under the *Roads Act* 1993.

Revised plans are to be submitted and approved by Council with driveway application. An "Application to carry out works in a public road" available from Council's website http://www.woollahra.nsw.gov.au. must be completed with plans/sections complying with the above and submitted to Council's Customer Service Centre and approved by Council prior to the issue of a Construction Certificate. For any technical enquiries regarding alteration to existing footpath levels, alignments or inspections, please contact Council's Works Supervisor on 9391 7982.

The *Certifying Authority* has no discretion to reduce or increase the number or area of car parking or commercial parking spaces required to be provided and maintained by this consent.

Standard Condition: C45

C.13 Stormwater management plan (Site greater than 500m²)(Clause 25(2) WLEP 1995)

The *Construction Certificate* plans and specifications, required by clause 139 of the *Regulation*, must include a *Stormwater Management Plan* for the site.

The Stormwater Management Plan must detail:

- a. general design in accordance with Amended Stormwater disposal concept plan prepared by Harris Page & Assoc Dwg No SW-00 to 04 Rev A dated 16.07.09 other than amended by this and other conditions;
- b. the discharge of stormwater, by direct connection, to Council's stormwater pipeline located on the corner of Roylston Lane and Hampden Street;
- c. compliance the objectives and performance requirements of the BCA;
- d. any rainwater tank required by BASIX commitments including their overflow connection to the *Stormwater Drainage System*, and
- e. general compliance with the Council's draft Development Control Plan Stormwater Drainage Management (draft version 1.1 public exhibition copy dated 14/12/2006), and
- f. on-site stormwater detention ("OSD").

OSD Requirements

The minimum (OSD) Site Storage Requirements ("SSR") and the Peak Site Discharge ("PSD") from the site must be in accordance with the following minimum storage/discharge relationships based upon a 1000m^2 site area:

Average Reoccurrence Interval	PSD L/s	Minimum Site Storage Requirement (SSR) m3
2 year	23.5 L/s	$4m^3$
100 year	34 L/s	25m³ – Dwelling House
		27m³ – Residential Flat Building
		29m³ – Other Development
All values based on per 1000m ² site area (interpolate to site area).		

Where a rainwater tank is proposed in conjunction with OSD, the volume of the rainwater tank may contribute to the SSR as follows:

- i. Where the rainwater tank is used for external uses only, 40% of the rainwater tank volume to a maximum of $4m^3$, or
- ii. Where the rainwater tank is used for external and internal uses, 75% of the rainwater tank volume to a maximum of 7.5m³.

Example: The Site Storage Requirements may be 25,000 litres and a 10,000 litre rainwater tank is to be used for garden irrigation. Therefore, the rainwater tank contributes 4,000 litres toward SSR. Therefore, the OSD tank needs to be 21,000 litres (25,000 litres less the 4,000 litres allowance). Note: $1 \text{ m}^3 =$ 1.000 litres.

The Stormwater Management Plan must include the following specific requirements:

Layout plan

A detailed drainage plan at a scale of 1:100 based on drainage calculations prepared in accordance with the Institute of Engineers Australia publication, Australian Rainfall and Runoff, 1987 edition or most current version thereof.

It must include:

- 1. All pipe layouts, dimensions, grades, lengths and material specification,
- Location of On-Site Detention, 2.
- All invert levels reduced to Australian Height Datum (AHD), 3.
- Location and dimensions of all drainage pits, 4.
- Point and method of connection to Councils drainage infrastructure, and 5.
- Overland flow paths over impervious areas.

On-site Detention (OSD) details:

- Any potential conflict between existing and proposed trees and vegetation,
- Internal dimensions and volume of the proposed detention storage,
- Diameter of the outlet to the proposed detention storage basin,
- Plans, elevations and sections showing the detention storage basin invert level, centreline level of outlet, top water level, finished surface level and adjacent structures,
- Details of access and maintenance facilities,
- Construction and structural details of all tanks and pits and/or manufacturer's specifications for proprietary products,
- Details of the emergency overland flow-path (to an approved Council drainage point) in the event of a blockage to the on-site detention system,
- Non-removable fixing details for orifice plates where used,

Copies of certificates of title, showing the creation of private easements to drain water by gravity, if required.

Subsoil Drainage - Subsoil drainage details, clean out points, discharge point.

Note: This Condition is imposed to ensure that site stormwater is disposed of in a controlled and sustainable manner.

C.14 Flood protection

The Construction Certificate plans and specifications, required by Clause 139 of the Regulation, must include a Flood Risk Management Plan on the basis of a 1:100 year flood as shown on the Flooding Report by Henry & Hymas P/L Ref: A08272/af dated 1 September 2009 and Flood Study plan by Harris Page & Assoc Dwg No SW-02 Rev C dated 1 September 2009. The levels in Cascade Street and are summarised as follows:

Unit No.	Section No.	TWL(1:100)
1	1	19.417
2	2	18.594
3	3	17.811
4	3B	16.931
5	4	16.16

all properties are to be protected along the Cascade St frontage by appropriate bunding to protect the site from the 1:100 flood level plus freeboard as shown below:

- a) Habitable floor levels not less than 300mm above the flood level.
- b) Non-habitable floor levels not less than 150mm above flood level.
- c) Driveway crest not less than 150mm above flood level before descending into the site (as applicable).

Note: The revised driveway profile, gradients and transitions must be in accordance with Australian Standard 2890.1 – 2004, Part 1 (Off-street car parking). The driveway profile submitted to Council must contain all relevant details: reduced levels, proposed grades and distances. Council will not allow alteration to existing reduced levels within the road or any other public place to achieve flood protection. Standard Condition: C54

C.15 Swimming and Spa Pools – Child Resistant Barriers

The *Construction Certificate* plans and specifications required by Clause 139 of the *Regulation* must demonstrate compliance (by showing the proposed location of all childresistant barriers and the resuscitation sign) with the provisions of the *Swimming Pools Act* 1992.

Note: A statement to the effect that isolation swimming pool fencing complying with AS1926 will be installed does not satisfy this condition. The location of the required barriers and the sign must be detailed upon the *Construction Certificate* plans.

Standard Condition: C55

C.16 Swimming and Spa Pools – Backwash

The *Construction Certificate* plans and specification required to be submitted pursuant to clause 139 of the Regulation must detail the connection of backwash to Sydney Waters sewer in compliance with clause 10.9 (Figure 10.2) of AS/NZS 3500.2.2:1996.

Note: The plans must show the location of Sydney Waters sewer, the yard gully or any new connection to the sewer system including a detailed cross section of the connection complying with clause 10.9 (Figure 10.2) of AS/NZS 3500.2.2:1996.

Note: The discharge of backwash water to any stormwater system is water pollution and an offence under the *Protection of the Environment Operations Act* 1997. The connection of any backwash pipe to any stormwater system is an offence under the *Protection of the Environment Operations Act* 1997. Standard Condition: C56

C.17 Acoustic Certification of Mechanical Plant & Equipment

The *Construction Certificate* plans and specification required to be submitted pursuant to clause 139 of the *Regulation* must be accompanied by a certificate from a *professional engineer* (acoustic engineer) certifying that the noise level measured at any boundary of the site at any time while the proposed mechanical plant and equipment is operating will not exceed the *background noise level*. Where noise sensitive receivers are located within the site, the noise level is measured from the nearest strata, stratum or community title land and must not exceed *background noise level*, at any time.

In particular to the mechanical plant and air conditioning condensers, the applicant explore all mitigation strategies for controlling noise at the source, in transmission and at all affected receivers so that compliance is achieved for both the day and evening periods at the affected residential receivers. The applicant shall forward a revised acoustic report which will detail after plant selection all mitigation strategies and acoustic treatments; the feasibility in implementing the mitigation strategies and acoustic treatments; and an explanation that mechanical plant and air conditioning condensers will comply or otherwise with the prescribed Environmental Noise Criteria at all affected residences.

The *background noise level* is the underlying level present in the ambient noise, excluding the subject noise source, when extraneous noise is removed.

Where sound attenuation is required this must be detailed.

Note: Further information including lists of Acoustic Engineers can be obtained from:

- **1. Australian Acoustical Society**—professional society of noise-related professionals (www.acoustics.asn.au/index.php).
- **2. Association of Australian Acoustical Consultants**—professional society of noise related professionals (www.aaac.org.au). Standard Condition: C62

C.18 Acoustic Certification of Automated Garage Doors

- 1. The acoustic treatments recommended in Section 4.2 of the Acoustic Assessment Report (Ref. No. 2007772.5/0728/R0/TT dated 28 July 2009) prepared by Acoustic Logic Consultancy being fully incorporated during the installation of the automated garage doors.
- 2. The *Construction Certificate* plans and specification required to be submitted pursuant to clause 139 of the *Regulation* must be accompanied by a certificate from a *professional engineer* (acoustic engineer) certifying that the noise level measured at any boundary of the site at any time while the proposed mechanical plant and equipment is operating will not exceed the *background noise level*. Where noise sensitive receivers are located within the site, the noise level is measured from the nearest strata, stratum or community title land and must not exceed *background noise level*, at any time.

The *background noise level* is the underlying level present in the ambient noise, excluding the subject noise source, when extraneous noise is removed.

Where sound attenuation is required this must be detailed.

Note: Further information including lists of Acoustic Engineers can be obtained from:

- **1. Australian Acoustical Society**—professional society of noise-related professionals (www.acoustics.asn.au/index.php).
- **2. Association of Australian Acoustical Consultants**—professional society of noise related professionals (www.aaac.org.au). Standard Condition: C62

C.19 Site Remediation

a. Clause 7(1) (b) and (c) of the State Environmental Planning Policy No. 55 – 'Remediation of land' requires that where the land is contaminated, Council must be satisfied that the land is suitable in its contaminated state or will be suitable after remediation for the proposed 'residential with minimal soil access' and development.

The Stage 2 Detailed Site Investigation submitted by the application found *the site* required remediation to be suitable for the proposed development. The preparation of a Remedial Action Plan for implementation prior to and during the proposed construction works is required for the site. The Remedial Action Plan shall identify the actions required to make the site suitable for the proposed use. Validation that remediation has been undertaken in accordance with the Remedial Action Plan be submitted prior to the construction certificate being issued. 'Cap and contain' as a remedial strategy should be considered only where other preferred options of the ANZECC and NHMRC remediation hierarchy are not applicable.

- b. The applicant shall engage an accredited *site auditor* to independently review the Stage 1 Preliminary Site Investigation and Stage 2 Detailed Site Investigation prepared by Environmental Investigation Services and the suitability and appropriateness of the Remedial Action Plan to be prepared for the site. Before issuing a site audit statement, the site auditor is to prepare and finalise a site audit report which will contain information and discussion that support the auditor's conclusions presented in the site audit statement. The accredited site auditor must provide Council with a copy of the site audit report and site audit statement prior to the issue of a construction certificate. The auditor's recommendations regarding the management of any contamination on the site are to be actioned prior to the issue of an occupation certificate.
- c. Any new information which comes to light during demolition, remediation or construction works which has the potential to alter previous conclusions about site contamination and remediation must be notified to Council immediately after discovery.

C.20 Light and Ventilation

The Construction Certificate plans and specifications, required to be submitted to the Certifying Authority pursuant to clause 139 of the Regulation, must detail all a lighting, mechanical ventilation or air-conditioning systems complying with Part F.4 of the BCA or clause 3.8.4 and 3.8.5 of the BCA Housing Provisions, inclusive of AS 1668.1, AS 1668.2 and AS/NZS 3666.1. If an alternate solution is proposed then the Construction Certificate application must include a statement as to how the performance requirements of the BCA are to be complied with and support the performance based solution by expert evidence of suitability. This condition does not set aside the mandatory requirements of the Public Health (Microbial Control) Regulation2000 in relation to regulated systems. This condition does not set aside the effect of the Protection of the Environment Operations Act 1997 in relation to offensive noise or odour.

Note: Clause 98 of the Regulation requires compliance with the BCA. Clause 145 of the *Regulation* prevents the issue of a *Construction Certificate* unless the *Accredited Certifier/Council* is satisfied that compliance has been achieved. Schedule 1, Part 3 of the *Regulation* details what information must be submitted with any *Construction Certificate*. It is the Applicant's responsibility to demonstrate compliance through the Construction Certificate application process. Applicants must also consider possible noise and odour nuisances that may arise. The provisions of the *Protection of the Environment Operations Act* 1997 have overriding effect if offensive noise or odour arises from the use. Applicant's must pay attention to the location of air intakes and air exhausts relative to sources of potentially contaminated air and neighbouring windows and air intakes respectively, see section 2 and 3 of <u>AS 1668.2</u>.

Standard Condition C59 (Autotext CC59)

D. Conditions which must be satisfied prior to the commencement of any development work

D.1 Compliance with Building Code of Australia and insurance requirements under the Home Building Act 1989

For the purposes of section 80A (11) of the Act, the following conditions are prescribed in relation to a development consent for development that involves any building work:

- a) that the work must be carried out in accordance with the requirements of the Building Code of Australia.
- b) in the case of residential building work for which *the Home Building Act 1989* requires there to be a contract of insurance in force in accordance with Part 6 of that Act, that such a contract of insurance is in force before any building work authorised to be carried out by the consent commences.

This condition does not apply:

- a) to the extent to which an exemption is in force under clause 187 or 188, subject to the terms of any condition or requirement referred to in clause 187 (6) or 188 (4),
- b) to the erection of a temporary building.

In this condition, a reference to the BCA is a reference to that code as in force on the date the application for the relevant construction certificate is made.

Note: This condition must be satisfied prior to commencement of any work in relation to the contract of insurance under the Home Building Act 1989. This condition also has effect during the carrying out of all building work with respect to compliance with the Building Code of Australia.

Standard Condition: D1

D.2 Dilapidation Reports for existing buildings

Dilapidation surveys must be conducted and dilapidation reports prepared by a *professional engineer* (structural) of all buildings on land whose title boundary abuts the site and of such further buildings located within the likely "zone of influence" of any excavation, dewatering and/or construction induced vibration.

These properties must include (but not limited to):

- 75 Cascade Street.
- 77 Cascade Street
- 79 Cascade Street
- 81 Cascade Street

- 83 Cascade Street
- 85 Cascade Street
- 87 Cascade Street

The dilapidation reports must be completed and submitted to *Council* with the *Notice of Commencement* prior to the commencement of any *development work*.

Where excavation of the site will extend below the level of any immediately adjoining building the *principal contractor* or *owner builder* must give the adjoining building owner(s) a copy of the dilapidation report for their building(s) and a copy of the *notice of commencement* required by s81A(2) of the *Act* not less than two (2) days prior to the commencement of any work.

Note: The reasons for this condition are:

- To provide a record of the condition of buildings prior to the development being carried out
- To encourage developers and its contractors to use construction techniques that will minimise the risk of damage to buildings on neighbouring land

Also refer to the Dilapidation Report Advising for more information regarding this condition Standard Condition: D4

D.3 Dilapidation Reports for Public Infrastructure

To clarify the existing state of public infrastructure prior to the commencement of any development (including prior to any demolition), the *Principal Contractor* must submit a dilapidation report, prepared by a *professional engineer*, on Council's infrastructure within and near the development site.

The dilapidation report must be submitted to Council prior to the commencement of any work and include:

- a. Photographs showing any existing damage to the road pavement fronting the site,
- b. Council's infrastructure for the full property frontage on Cascade Street
- c. The entire laneway (Roylston Lane)
- d. Photographs showing any existing damage to the kerb and gutter fronting the site,
- e. Photographs showing any existing damage to the footway including footpath pavement fronting the site,
- f. Photographs showing any existing damage to retaining walls within the footway or road, and
- g. Closed circuit television/video inspection (in DVD format) of public stormwater drainage systems fronting, adjoining or within the site and
- h. The full name and signature of the professional engineer.

The reports are to be supplied in both paper copy and electronic format in Word. Photographs are to be in colour, digital and date stamped.

The dilapidation report must specify (with supporting photographic/DVD evidence) the exact location and extent of any damaged or defective public infrastructure prior to the commencement of any work. If the required report is not submitted then Council will assume there was no damage to any infrastructure in the immediate vicinity of the site prior to the commencement of any work under this consent.

Note: If the Principal Contractor fails to submit the dilapidation report required by this condition and damage is occasioned to public assets adjoining the site Council will deduct from security any costs associated with remedying, repairing or replacing damaged public infrastructure. Nothing in this condition prevents Council making any claim against security held for this purpose.

Standard Condition: D5

D.4 Construction Management Plan

As a result of the site constraints, limited space and access a Construction Management Plan is to be submitted to Council. Also, due to the lack of on-street parking a Work Zone may be required during construction.

A construction management plan must be submitted and approved by Council's Development Engineer. The plan must:-

- a) Describe the anticipated impact of the demolition, excavation and construction works on:
 - Local traffic routes
 - Pedestrian circulation adjacent to the building site
 - On-street parking in the local area
- b) Describe the means proposed to:
 - Manage construction works to minimise such impacts,
 - Provide for the standing of vehicles during construction,
 - Provide for the movement of trucks to and from the site, and deliveries to the site
- c) Show the location of:
 - Any site sheds and any anticipated use of cranes and concrete pumps,
 - Any areas of Council property on which it is proposed to install a Works Zone (Construction Zone)
 - Structures to be erected such as hoardings, scaffolding or shoring
 - Any excavation
- d) Describe the excavation impact on the area including
 - Number and types of trucks to be used
 - Time frame
 - Streets to be used
 - Routes to be taken
 - Directions of travel
 - Truck storage areas
 - It is recommended that vehicle routes be shared
 - Excavation is to only be carried out outside peak and school hours between 9.30am to 2.30pm week days
- e) Protect Trees, Bushland and Public Open Space:
 - Show the location of all Tree Protection (Exclusion) Zones as required within the conditions of this development consent.
 - The storage of building materials in or access through the Reserve will not be permitted without prior approval by Council.

The Plan must make provision for all materials, plant, etc. to be stored within the development site at all times during construction. Structures or works on Council property such as hoardings, scaffolding, shoring or excavation need separate approval from Council. Standing of cranes and concrete pumps on Council property will need approval on each occasion.

Note: A minimum of eight weeks will be required for assessment. Work must not commence until the Construction Management Plan is approved. Failure to comply with this condition may result in fines and proceedings to stop work.

Standard Condition: D9

D.5 Works (Construction) Zone – Approval & Implementation

A works zone is required for this development. The *principal contractor* or *owner* must apply for a works zone. If the works zone is approved the *principal contractor* or *owner* must pay all fees for and implement the required works zone before commencement of any work.

The *principal contractor* must pay all fees associated with the application and occupation and use of the road as a works zone. All works zone signs must have been erected by Council to permit enforcement of the works zone by Rangers and Police before commencement of any work. Signs are not erected until full payment of works zone fees.

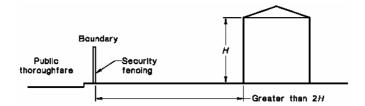
Note: The *principal contractor* or *owner* must allow not less than four to six weeks (for routine applications) from the date of making an application to the Traffic Committee (Woollahra Local Traffic Committee) constituted under the Clause 22 of the *Transport Administration (General) Regulation* 2000 to exercise those functions delegated by the Roads and Traffic Authority under Section 50 of the *Transport Administration Act* 1988.

Note: The enforcement of the works zone is at the discretion of Council's Rangers and the NSW Police Service. The principal contractor must report any breach of the works zone to either Council or the NSW Police Service.

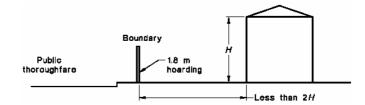
Standard Condition: D10

D.6 Security Fencing, Hoarding and Overhead Protection

Security fencing must be provided around the perimeter of the development site, including any additional precautionary measures taken to prevent unauthorised entry to the site at all times during the demolition, excavation and construction period. Security fencing must be the equivalent 1.8m high chain wire as specified in AS 1725.



Where the development site adjoins a public thoroughfare, the common boundary between them must be fenced for its full length with a hoarding, unless the least horizontal distance between the common boundary and the nearest parts of the structure is greater than twice the height of the structure. The hoarding must be constructed of solid materials (chain wire or the like is not acceptable) to a height of not less than 1.8 m adjacent to the thoroughfare.

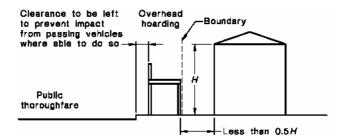


Where a development site adjoins a public thoroughfare with a footpath alongside the common boundary then, in addition to the hoarding required above, the footpath must be covered by an *overhead protective structure* and the facing facade protected by heavy-duty scaffolding, unless either:

- a) the vertical height above footpath level of the structure being demolished is less than 4.0 m; or
- b) the least horizontal distance between footpath and the nearest part of the structure is greater than half the height of the structure.

The overhead structure must consist of a horizontal platform of solid construction and vertical supports, and the platform must:

- a) extend from the common boundary to 200mm from the edge of the carriageway for the full length of the boundary;
- b) have a clear height above the footpath of not less than 2.1 m;
- c) terminate 200mm from the edge of the carriageway (clearance to be left to prevent impact from passing vehicles) with a continuous solid upstand projecting not less than 0.5 m above the platform surface; and
- d) together with its supports, be designed for a uniformly distributed live load of not less than 7 kPa.



The *principal contractor* or *owner builder* must pay all fees associated with the application and occupation and use of the road (footway) for required hoarding or overhead protection.

The *principal contractor* or *owner builder* must ensure that Overhead Protective Structures are installed and maintained in accordance with WorkCover NSW Code of Practice - Overhead Protective Structures, gazetted 16 December 1994, as commenced 20 March 1995. This can be downloaded from:

 $\underline{http://www.workcover.nsw.gov.au/Publications/LawAndPolicy/CodesofPractice/oheadprotstructs.htm.}$

Security fencing, hoarding and overhead protective structure must not obstruct access to utilities services including but not limited to man holes, pits, stop valves, fire hydrants or the like.

Note: The *principal contractor* or *owner* must allow not less than two (2) weeks from the date of making a hoarding application for determination. Any approval for a hoarding or overhead protection under the *Roads Act* 1993 will be subject to its own conditions and fees.

Standard Condition: D11 (Autotext DD11)

D.7 Site Signs

The *Principal Contractor* or *owner builder* must ensure that the sign required by clauses 98A and 227A of the *Regulation* is erected and maintained at all times.

"Erection of signs

- For the purposes of section 80A (11) of the *Act*, the requirements of subclauses (2) and (3) are prescribed as conditions of a development consent for development that involves any building work, subdivision work or demolition work.
- A sign must be erected in a prominent position on any site on which building work, subdivision `work or demolition work is being carried out:
 - showing the name, address and telephone number of the principal certifying authority for the work, and
 - b. showing the name of the principal contractor (if any) for any building work and a telephone number on which that person may be contacted outside working hours, and
 - c. stating that unauthorised entry to the work site is prohibited.
- Any such sign is to be maintained while the building work, subdivision work or demolition work is being carried out, but must be removed when the work has been completed.
- This clause does not apply in relation to building work, subdivision work or demolition work that is carried out inside an existing building that does not affect the external walls of the building.
- This clause does not apply in relation to Crown building work that is certified, in accordance with section 116G of the Act, to comply with the technical provisions of the State's building laws."

Note: *PCA* and *principal contractors* must also ensure that signs required by this clause are erected and maintained (see clause 227A which imposes a penalty exceeding \$1,000).

Note: If *Council* is appointed as the *PCA* it will provide the sign to the *principal contractor* or *owner builder* who must ensure that the sign is erected and maintained as required by Clause 98A of the *Regulation*. Standard Condition: D12

D.8 Toilet Facilities

Toilet facilities are to be provided, at or in the vicinity of the work site on which work involved in the erection or demolition of a building is being carried out, at the rate of one toilet for every 20 persons or part of 20 persons employed at the site. Each toilet provided:

- a) must be a standard flushing toilet, and
- b) must be connected to a public sewer, or
- c) if connection to a public sewer is not practicable, to an accredited sewage management facility approved by the council, or
- d) if connection to a public sewer or an accredited sewage management facility is not practicable, to some other sewage management facility approved by the council.

The provision of toilet facilities in accordance with this condition must be completed before any other work is commenced.

In this condition:

accredited sewage management facility means a sewage management facility to which Division 4A of Part 3 of the *Local Government (Approvals) Regulation* 1993 applies, being a sewage management facility that is installed or constructed to a design or plan the subject of a certificate of accreditation referred to in clause 95B of the *Local Government (Approvals) Regulation* 1993.

approved by the council means the subject of an approval in force under Division 1 of Part 3 of the Local Government (Approvals) Regulation 1993.

public sewer has the same meaning as it has in the *Local Government (Approvals) Regulation* 1993.

sewage management facility has the same meaning as it has in the Local Government (Approvals) Regulation 1993.

Note: This condition does not set aside the requirement to comply with Workcover NSW requirements. Standard Condition: D13

D.9 Erosion and Sediment Controls – Installation

The *principal contractor* or *owner builder* must install and maintain water pollution, erosion and sedimentation controls in accordance with:

- a) The Soil and Water Management Plan if required under this consent;
- b) "Do it Right On Site, Soil and Water Management for the Construction Industry" published by the Southern Sydney Regional Organisation of Councils, 2001; and
- c) "Managing Urban Stormwater Soils and Construction" published by the NSW Department of Housing 4th Edition" ('The Blue Book').

Where there is any conflict The Blue Book takes precedence.

Note: The International Erosion Control Association – Australasia (http://www.austieca.com.au/) lists consultant experts who can assist in ensuring compliance with this condition. Where Soil and Water Management Plan is required for larger projects it is recommended that this be produced by a member of the International Erosion Control Association – Australasia.

Note: The "Do it Right On Site, Soil and Water Management for the Construction Industry" publications can be down loaded free of charge from www.woollahra.nsw.gov.au.

Note: A failure to comply with this condition may result in penalty infringement notices, prosecution, notices and orders under the Act and/or the *Protection of the Environment Operations Act* 1997 without any further warning. It is a criminal offence to cause, permit or allow pollution.

Note: Section 257 of the *Protection of the Environment Operations Act* 1997 provides inter alia that "the occupier of premises at or from which any pollution occurs is taken to have caused the pollution"
Warning: Irrespective of this condition any person occupying the site may be subject to proceedings under the *Protection of the Environment Operations Act* 1997 where pollution is caused, permitted or allowed as the result of their occupation of the land being developed.

Standard Condition: D14

D.10 Building - Construction Certificate, Appointment of Principal Certifying Authority, Appointment of Principal Contractor and Notice of Commencement (s81A(2) of the Act)

The erection of the building in accordance with this development consent must not be commenced until:

- A construction certificate for the building work has been issued by the consent authority, the council (if the council is not the consent authority) or an accredited Certifier, and
- b) The person having the benefit of the development consent has:
 - Appointed a principal certifying authority for the building work, and
 - Notified the principal certifying authority that the person will carry out the building work as an owner-builder, if that is the case, and
- c) the principal certifying authority has, no later than 2 days before the building work commences:
 - Notified the consent authority and the council (if the council is not the consent authority) of his or her appointment, and
 - Notified the person having the benefit of the development consent of any critical stage inspections and other inspections that are to be carried out in respect of the building work, and
- d) The person having the benefit of the development consent, if not carrying out the work as an owner-builder, has:
 - Appointed a principal contractor for the building work who must be the holder of a contractor licence if any residential building work is involved, and
 - Notified the principal certifying authority of any such appointment, and
 - Unless that person is the principal contractor, notified the principal contractor of any critical stage inspections and other inspections that are to be carried out in respect of the building work, and
 - Given at least 2 days' notice to the council of the person's intention to commence the erection of the building.

Note: *building* has the same meaning as in section 4 of the *Act* and includes part of a building and any structure or part of a structure.

Note: *new building* has the same meaning as in section 109H of the Act and includes an altered portion of, or an extension to, an existing building.

Note: The commencement of demolition works associated with an altered portion of, or an extension to, an existing building is considered to be the commencement of building work requiring compliance with section 82A(2) of the *Act* (including the need for a *Construction Certificate*) prior to any demolition work. See: *Over our Dead Body Society Inc v Byron Bay Community Association Inc* [2001] NSWLEC 125.

Note: *Construction Certificate* Application, *PCA* Service Agreement and *Notice of Commencement* forms can be downloaded from Council's website www.woollahra.nsw.gov.au .

Note: It is an offence for any person to carry out the erection of a *building* in breach of this condition and in breach of section 81A(2) of the Act.

Standard Condition: D15

D.11 Notification of *Home Building Act* 1989 requirements

- a) For the purposes of section 80A (11) of the Act, the requirements of this condition are prescribed as conditions of a development consent for development that involves any residential building work within the meaning of the Home Building Act 1989.
- b) Residential building work within the meaning of the <u>Home Building Act 1989</u> must not be carried out unless the principal certifying authority for the development to which the work relates (not being the council) has given the council written notice of the following information:

- In the case of work for which a *principal contractor* is required to be appointed:
 - the name and licence number of the principal contractor, and
 - the name of the insurer by which the work is insured under Part 6 of that Act.
- In the case of work to be done by an owner-builder:
 - the name of the owner-builder, and
 - if the owner-builder is required to hold an owner-builder permit under that Act, the number of the owner-builder permit.
- c) If arrangements for doing the residential building work are changed while the work is in progress so that the information notified under subclause (2) becomes out of date, further work must not be carried out unless the principal certifying authority for the development to which the work relates (not being the council) has given the council written notice of the updated information.
- d) This clause does not apply in relation to Crown building work that is certified, in accordance with section 116G of the Act, to comply with the technical provisions of the State's building laws.

 Standard Condition: D17

D.12 Establishment of boundary location, building location and datum

Prior to the commencement of any work the principal contractor or owner builder must ensure that a surveyor registered under the *Surveying Act* 2002 sets out:

- a) the boundaries of the *site* by permanent marks (including permanent recovery points);
- b) the location and level of foundation excavations, footings, walls and slabs by permanent marks, pegs or profiles relative to the boundaries of the land and relative to Australian Height Datum ("AHD") in compliance with the approved plans;
- c) establishes a permanent datum point (bench mark) within the boundaries of the *site* relative to AHD; and
- d) provides a copy of a survey report by the registered surveyor detailing, the title boundaries, pegs/profiles, recovery points and bench mark locations as established pursuant to this condition to the PCA.

Note: Where the *principal contractor* or *owner builder* notes any discrepancy between the approved development consent and the *Construction Certificate*, especially in relation to the height, location or external configuration of the building (but not limited to these issues) the *principal contractor* or *owner builder* should not proceed until satisfied that the variations as shown are consistent with the consent. Failure to do so may result in a breach of development consent.

Note: On larger developments, or where boundary redefinition is required, the placement of new State Survey
Marks as permanent marks should be considered by the registered surveyor.

Standard Condition: D18

D.13 Checking Construction Certificate plans & protecting assets owned by the Sydney Water Corporation

Construction Certificate plans must be stamped by the Sydney Water Corporation prior to the commencement of any development work. This is required to ensure that buildings close to or over Sydney Water Corporation assets are identified and requirements for protecting them are implemented.

Note: Further information can be obtained from the Sydney Water Corporation on or telephone 13 20 92 or by visiting their web site:

http://www.sydneywater.com.au/html/yourhome/quick_check/building_renovating.cfm Standard Condition: D19

E. Conditions which must be satisfied during any development work

E.1 Compliance with Building Code of Australia and insurance requirements under the Home Building Act 1989

For the purposes of section 80A (11) of the Act, the following condition is prescribed in relation to a development consent for development that involves any building work:

- a) that the work must be carried out in accordance with the requirements of the Building Code of Australia,
- b) in the case of residential building work for which the Home Building Act 1989 requires there to be a contract of insurance in force in accordance with Part 6 of that Act, that such a contract of insurance is in force before any building work authorised to be carried out by the consent commences.

This condition does not apply:

- a) to the extent to which an exemption is in force under clause 187 or 188, subject to the terms of any condition or requirement referred to in clause 187 (6) or 188 (4) of the Regulation, or
- b) to the erection of a temporary building.

In this clause, a reference to the BCA is a reference to that Code as in force on the date the application for the relevant construction certificate is made.

Standard Condition: E1

E.2 Compliance with Australian Standard for Demolition

Demolition of buildings and structures must comply with Australian Standard AS 2601—1991: The Demolition of Structures, published by Standards Australia, and as in force at 1 July 1993.

Standard Condition: E2

E.3 Compliance with Construction Management Plan

All development activities and traffic movements must be carried out in accordance with the approved construction management plan. All controls in the Plan must be maintained at all times. A copy of the Plan must be kept on-site at all times and made available to the *PCA* or *Council* on request.

Note: Irrespective of the provisions of the Construction Management Plan the provisions of traffic and parking legislation prevails.

Standard Condition: E3

E.4 Requirement to notify about new evidence

Any new information which comes to light during remediation, demolition or construction works which has the potential to alter previous conclusions about site contamination, heritage significance, threatened species or other relevant matters must be immediately notified to Council and the Principal Certifying Authority..

Standard Condition: E4

E.5 Critical Stage Inspections

Critical stage inspections must be called for by the *principal contractor* or *owner builder* as required by the PCA, any PCA service agreement, the *Act* and the *Regulation*.

Work must not proceed beyond each critical stage until the PCA is satisfied that work is proceeding in accordance with this consent, the Construction Certificate(s) and the *Act*. *critical stage inspections* means the inspections prescribed by the *Regulations* for the purposes of section 109E(3)(d) of the *Act* or as required by the *PCA* and any PCA Service Agreement.

Note: The PCA may require inspections beyond mandatory critical stage inspections in order that the PCA be satisfied that work is proceeding in accordance with this consent.

Note: The PCA may, in addition to inspections, require the submission of Com*pliance Certificates*, survey reports or evidence of suitability in accordance with Part A2.2 of the BCA in relation to any matter relevant to the development.

Standard Condition: E5

E.6 Hours of Work - Amenity of the neighbourhood

- a) No work must take place on any Sunday or public holiday,
- b) No work must take place before 7am or after 5pm any weekday,
- c) No work must take place before 7am or after 1pm any Saturday, and
- d) No piling, piering, cutting, boring, drilling, rock breaking, rock sawing, jack hammering or bulk excavation of land or loading of material to or from trucks must take place before 9am or after 4pm any weekday, or before 9am or after 1pm any Saturday.
- e) No rock excavation being cutting, boring, drilling, breaking, sawing, jack hammering or bulk excavation of rock, must occur without a 15 minute break every hour.

This condition has been imposed to mitigate the impact of work upon the amenity of the neighbourhood. Impact of work includes, but is not limited to, noise, vibration, dust, odour, traffic and parking impacts.

Note: The use of noise and vibration generating plant and equipment and vehicular traffic, including trucks in particular, significantly degrade the amenity of neighbourhoods and more onerous restrictions apply to these activities. This more invasive work generally occurs during the foundation and bulk excavation stages of development. If you are in doubt as to whether or not a particular activity is considered to be subject to the more onerous requirement (9am to 4pm weekdays and 9am to 1pm Saturdays) please consult with Council.

Note: Each and every breach of this condition by any person may be subject to separate penalty infringement notice or prosecution.

Note: The delivery and removal of plant, equipment and machinery associated with wide loads subject to RTA and Police restrictions on their movement out side the approved hours of work will be considered on a case by case basis.

Note: Compliance with these hours of work does not affect the rights of any person to seek a remedy to offensive noise as defined by the *Protection of the Environment Operations Act* 1997, the *Protection of the Environment Operations (Noise Control) Regulation* 2000.

Note: EPA Guidelines can be down loaded from http://www.epa.nsw.gov.au/noise/nglg.htm .

Note: see http://www.epa.nsw.gov.au/resources/ci build sheet7.pdf
Standard Condition: E6

E.7 Maintenance of Vehicular and Pedestrian Safety and Access

The *principal contractor* or *owner builder* and any other person acting with the benefit of this consent must:

Not erect or maintain any gate or fence swing out or encroaching upon the road or the footway.

- a) Not use the road or footway for the storage of any article, material, matter, waste or thing.
- b) Not use the road or footway for any *work*.
- c) Keep the road and footway in good repair free of any trip hazard or obstruction.
- d) Not stand any plant and equipment upon the road or footway.

This condition does not apply to the extent that a permit or approval exists under the section 73 of the *Road Transport (Safety and Traffic Management) Act* 1999, section 138 of the *Roads Act* 1993 or section 94 of the *Local Government Act* 1993 except that at all time compliance is required with:

- a) Australian Standard AS 1742 (Set) Manual of uniform traffic control devices and all relevant parts of this set of standards.
- b) Australian Road Rules to the extent they are adopted under the *Road Transport (Safety and Traffic Management) (Road Rules) Regulation* 1999.

Note: Section 73 of the *Road Transport (Safety and Traffic Management) Act* 1999 allows the Police to close any road or road related area to traffic during any temporary obstruction or danger to traffic or for any temporary purpose. Any road closure requires Police approval.

Note: Section 138 of the *Roads Act* 1993 provides that a person must not:

- erect a structure or carry out a work in, on or over a public road, or
- dig up or disturb the surface of a public road, or
- remove or interfere with a structure, work or tree on a public road, or
- pump water into a public road from any land adjoining the road, or
- connect a road (whether public or private) to a classified road,

otherwise than with the consent of the appropriate roads authority.

Note: Section 68 of the *Local Government Act* 1993 provides that a person may carry out certain activities only with the prior approval of the council including:

- Part C Management of Waste:
 - a. For fee or reward, transport waste over or under a public place
 - b. Place waste in a public place
 - c. Place a waste storage container in a public place."
- Part E Public roads:
 - a. Swing or hoist goods across or over any part of a public road by means of a lift, hoist or tackle projecting over the footway
 - b. Expose or allow to be exposed (whether for sale or otherwise) any article in or on or so as to overhang any part of the road or outside a shop window or doorway abutting the road, or hang an article beneath an awning over the road."
 - c. Any work in, on or over the Road or Footway requires *Council* Approval and in the case of classified roads the NSW Roads and Traffic Authority. Road includes that portion of the road uses as a footway.

Standard Condition: E7

E.8 Tree Preservation

All persons must comply with Council's *Tree Preservation Order* ("the TPO"), other than where varied by this consent. The order applies to any tree, with a height greater than 5 metres or a diameter spread of branches greater than 3 metres, is subject to Council's Tree Preservation Order unless, exempted by specific provisions. Works to be carried out within a 5 metre radius of any tree, subject to the Tree Preservation Order, require the prior written consent of Council.

General Protection Requirements:

- a) There must be no excavation or *work* within the required Tree Protection Zone(s). The Tree Protection Zone(s) must be maintained during all *development work*.
- b) Where excavation encounters tree roots with a diameter exceeding 50mm excavation must cease. The *principal contractor* must procure an inspection of the tree roots exposed by a qualified arborist. Excavation must only recommence with the implementation of the recommendations of the qualified arborist or where specific instructions are given by Council's Tree Management Officer in strict accordance with such Council instructions.
- c) Where there is damage to any part of a tree the *principal contractor* must procure an inspection of the tree by a qualified arborist immediately. The *principal contractor* must immediately implement treatment as directed by the qualified arborist or where specific instructions are given by Council's Tree Management Officer in strict accordance with such Council instructions.

Note: Trees must be pruned in accordance with Australian Standard AS 4373 "Pruning of Amenity Trees" and WorkCover NSW Code of Practice Amenity Tree Industry.

Standard Condition: E8

E.9 Tree Preservation & Approved Landscaping Works

All landscape works must be undertaken in accordance with the approved landscape plan, arborist report, tree management plan and transplant method statement as applicable.

a) The following trees must be retained:

Trees on Private Land

Council Reference No:	Species	Location	Dimension (metres)
21	Eucalyptus robusta Swamp Mahogany	Rear – South east corner	9 x 5

Trees on Council Land

Council Reference No:	Species	Location	Dimension (metres)	Tree Value
19A	Flindersia australis Crow's Ash	Council verge – Cascade St north	8 x 4	\$1,861.23
19B	Flindersia australis Crow's Ash	Council verge – Cascade St centre	8 x 6	\$2,596.94
19C	Buckinghamia celsissima Ivory Curl Flower	Council verge – Cascade St south	3 x 3	\$548.73

Note: The tree trees required to be retained should appear coloured green on the construction certificate plans.

E.10 Maintenance of Environmental Controls

The *principal contractor* or *owner builder* must ensure that the following monitoring, measures and controls are maintained:

- a) Erosion and sediment controls,
- b) Dust controls,
- c) Dewatering discharges,
- d) Noise controls;
- e) Vibration monitoring and controls;
- f) Ablutions;

Note: See http://www.epa.nsw.gov.au/small business/builders.htm for additional information. Standard Condition: E11

E.11 Compliance with Geotechnical/Hydrogeological Monitoring Program

Excavation must be undertaken in accordance with the recommendations of the *Geotechnical / Hydrogeological Monitoring Program* and any oral or written direction of the supervising *professional engineer*.

The *principal contractor* and any sub-contractor must strictly follow the *Geotechnical / Hydrogeological Monitoring Program* for the development including, but not limited to;

- a) the location and type of monitoring systems to be utilised;
- b) recommended hold points to allow for inspection and certification of geotechnical and hydrogeological measures by the *professional engineer*; and
- c) the contingency plan.

Note: The consent authority cannot require that the author of the geotechnical/hydrogeological report submitted with the Development Application to be appointed as the *professional engineer* supervising the work however, it is the Council's recommendation that the author of the report be retained during the construction stage.

Standard Condition: E12

E.12 Support of adjoining land and buildings

A person must not to do anything on or in relation to the *site* (the supporting land) that removes the support provided by the supporting land to any other land (the supported land) or building (the supported building).

For the purposes of this condition, supporting land includes the natural surface of the site, the subsoil of the site, any water beneath the site, and any part of the site that has been reclaimed.

Note: This condition does not authorise any trespass or encroachment upon any adjoining or supported land or building whether private or public. Where any underpinning, shoring, soil anchoring (temporary or permanent) or the like is considered necessary upon any adjoining or supported land by any person the *principal contractor* or *owner builder* must obtain:

- a. the consent of the owners of such adjoining or supported land to trespass or encroach, or
- b. an access order under the Access to Neighbouring Land Act 2000, or
- c. an easement under section 88K of the Conveyancing Act 1919, or
- d. an easement under section 40 of the Land & Environment Court Act 1979 as appropriate.

Note: Section 177 of the *Conveyancing Act 1919* creates a statutory duty of care in relation to support of land. Accordingly, a person has a duty of care not to do anything on or in relation to land being developed (the supporting land) that removes the support provided by the supporting land to any other adjoining land (the supported land).

Note: Clause 20 of the *Roads (General) Regulation 2000* prohibits excavation in the vicinity of roads as follows: "**Excavations adjacent to road** - A person must not excavate land in the vicinity of a road if the excavation is capable of causing damage to the road (such as by way of subsidence) or to any work or structure on the road." Separate approval is required under the Roads Act 1993 for any underpinning, shoring, soil anchoring (temporary)) or the like within or under any road. Council will not give approval to permanent underpinning, shoring, soil anchoring within or under any road.

Note: The encroachment of work or the like is a civil matter of trespass or encroachment and Council does not adjudicate or regulate such trespasses or encroachments except in relation to encroachments upon any road, public place, crown land under Council's care control or management, or any community or operational land as defined by the *Local Government Act* 1993.

Standard Condition: E13

E.13 Vibration Monitoring

Vibration monitoring equipment must be installed and maintained, under the supervision of a *professional engineer* with expertise and experience in geotechnical engineering, between any potential source of vibration and any *building* identified by the *professional engineer* as being potentially at risk of movement or damage from settlement and/or vibration during the excavation and during the removal of any excavated material from the land being developed.

If vibration monitoring equipment detects any vibration at the level of the footings of any adjacent building exceeding the peak particle velocity adopted by the *professional engineer* as the maximum acceptable peak particle velocity an audible alarm must activate such that the *principal contractor* and any sub-contractor are easily alerted to the event.

Where any such alarm triggers all excavation works must cease immediately. Prior to the vibration monitoring equipment being reset by the *professional engineer* and any further work recommencing the event must be recorded and the cause of the event identified and documented by the *professional engineer*.

Where the event requires, in the opinion of the *professional engineer*, any change in work practices to ensure that vibration at the level of the footings of any adjacent building does not exceed the peak particle velocity adopted by the *professional engineer* as the maximum acceptable peak particle velocity these changes in work practices must be documented and a written direction given by the *professional engineer* to the *principal contractor* and any subcontractor clearly setting out required work practice.

The *principal contractor* and any sub-contractor must comply with all work directions, verbal or written, given by the *professional engineer*.

A copy of any written direction required by this condition must be provided to the *Principal Certifying Authority* within 24 hours of any event.

Where there is any movement in foundations such that damaged is occasioned to any adjoining building or such that there is any removal of support to supported land the professional engineer, principal contractor and any sub-contractor responsible for such work must immediately cease all work, inform the owner of that supported land and take immediate action under the direction of the professional engineer to prevent any further damage and restore support to the supported land.

Note: *Professional engineer* has the same mean as in Clause A1.1 of the BCA.

Note: *Building* has the same meaning as in section 4 of the Act i.e. "*building* includes part of a building and any structure or part of a structure".

Note: Supported land has the same meaning as in section 88K of the Conveyancing Act 1919. Standard Condition: E14

E.14 Erosion and Sediment Controls – Maintenance

The *principal contractor* or *owner builder* must maintain water pollution, erosion and sedimentation controls in accordance with:

- a) The Soil and Water Management Plan required under this consent;
- b) "Do it Right On Site, Soil and Water Management for the Construction Industry" published by the Southern Sydney Regional Organisation of Councils, 2001; and
- c) "Managing Urban Stormwater Soils and Construction" published by the NSW Department of Housing 4th Edition ("The Blue Book").

Where there is any conflict *The Blue Book* takes precedence.



Note: A failure to comply with this condition may result in penalty infringement notices, prosecution, notices and orders under the Act and/or the Protection of the Environment Operations Act 1997 without any further warning. It is a criminal offence to cause, permit or allow pollution.

Note: Section 257 of the Protection of the Environment Operations Act 1997 provides that "the occupier of premises at or from which any pollution occurs is taken to have caused the pollution".

Warning: Irrespective of this condition any person occupying the site may be subject to proceedings under the Protection of the Environment Operations Act 1997 where pollution is caused, permitted or allowed as the result of the occupation of the land being developed whether or not they actually cause the pollution. Standard Condition: E15

E.15 Disposal of site water during construction

The principal contractor or owner builder must ensure:

- a) Prior to pumping any water into the road or public stormwater system that approval is obtained from *Council* under section 138(1)(d) of the *Roads Act* 1993;
- b) That *water pollution*, as defined by the *Protection of the Environment Operations Act* 1997, does not occur as the result of the discharge to the road, public stormwater system or other place or any site water;
- c) That stormwater from any roof or other impervious areas is linked, via temporary downpipes and stormwater pipes, to a Council approved stormwater disposal system immediately upon completion of the roof installation or work creating other impervious areas.

Note: This condition has been imposed to ensure that adjoining and neighbouring land is not adversely affected by unreasonable overland flows of stormwater and that site water does not concentrate water such that they cause erosion and water pollution.

Standard Condition: E17

E.16 Check Surveys - boundary location, building location, building height, stormwater drainage system and flood protection measures relative to Australian Height Datum

The *Principal Contractor* or *Owner Builder* must ensure that a surveyor registered under the *Surveying Act 2002* carries out check surveys and provides survey certificates confirming the location of the building(s), ancillary works, flood protection works and the stormwater drainage system relative to the boundaries of the *site* and that the height of buildings, ancillary works, flood protection works and the stormwater drainage system relative to Australian Height Datum complies with this consent at the following critical stages.

The *Principal Contractor* or *Owner Builder* must ensure that work must not proceed beyond each of the following critical stages until compliance has been demonstrated to the *PCA*'s satisfaction:

- a) Upon the completion of foundation walls prior to the laying of any floor or the pouring of any floor slab and generally at damp proof course level;
- b) Upon the completion of formwork for floor slabs prior to the laying of any floor or the pouring of any concrete and generally at each storey;
- c) Upon the completion of formwork or framework for the roof(s) prior to the laying of any roofing or the pouring of any concrete roof;
- d) Upon the completion of formwork and steel fixing prior to pouring of any concrete for any ancillary structure, flood protection work, swimming pool or spa pool or the like;
- e) Upon the completion of formwork and steel fixing prior to pouring of any concrete for driveways showing transitions and crest thresholds confirming that driveway levels match Council approved driveway crossing levels and minimum flood levels.;
- f) Stormwater Drainage Systems prior to back filling over pipes confirming location, height and capacity of works.
- g) Flood protection measures are in place confirming location, height and capacity.

Note: This condition has been imposed to ensure that development occurs in the location and at the height approved under this consent. This is critical to ensure that building are constructed to minimum heights for flood protection and maximum heights to protect views and the amenity of neighbours.

Standard Condition: E20

E.17 Placement and use of Skip Bins

The *principal contractor* or *owner builder* must ensure that all waste storage containers, including but not limited to skip bins, must be stored within the site unless:

- a) Activity Approval has been issued by Council under section 94 of the *Local Government Act* 1993 to place the waste storage container in a public place, and
- b) Where located on the road it is located only in a positions where a vehicle may lawfully park in accordance with the Australian Road Rules to the extent they are adopted under the *Road Transport (Safety and Traffic Management) (Road Rules) Regulation* 1999.

Note: Waste storage containers must not be located on the footpath without a site specific activity approval.

Where such site specific activity approval is granted a 1.5m wide clear path of travel is maintained free of any trip hazards.

Standard Condition: E21

E.18 Prohibition of burning

There must be no burning of any waste or other materials. The burning of CCA (copper chrome arsenate) or PCP (pentachlorophenol) treated timber is prohibited in all parts of NSW. All burning is prohibited in the Woollahra local government area.

Note: Pursuant to the *Protection of the Environment Operations (Control of Burning) Regulation* 2000 all burning (including burning of vegetation and domestic waste) is prohibited except with approval. No approval is granted under this consent for any burning.

Standard Condition: E22

E.19 Dust Mitigation

Dust mitigation must be implemented in accordance with "Dust Control - Do it right on site" published by the Southern Sydney Regional Organisation of Councils.

This generally requires:

- a) Dust screens to all hoardings and site fences.
- b) All stockpiles or loose materials to be covered when not being used.
- c) All equipment, where capable, being fitted with dust catchers.
- d) All loose materials being placed bags before placing into waste or skip bins.
- e) All waste and skip bins being kept covered when not being filled or emptied.
- f) The surface of excavation work being kept wet to minimise dust.
- g) Landscaping incorporating trees, dense shrubs and grass being implemented as soon as practically possible to minimise dust.

Note: "Dust Control - Do it right on site" can be down loaded free of charge from Council's web site www.woollahra.nsw.gov.au or obtained from Council's office.

Note: Special precautions must be taken when removing asbestos or lead materials from development sites. Additional information can be obtained from www.workcover.nsw.gov.au and www.epa.nsw.gov.au. Other specific condition and advice may apply.

Note: Demolition and construction activities may affect local air quality and contribute to urban air pollution. The causes are dust, smoke and fumes coming from equipment or activities, and airborne chemicals when spraying for pest management. Precautions must be taken to prevent air pollution. Standard Condition: E23

E.20 Compliance with Council's Specification for Roadworks, Drainage and Miscellaneous Works Road works and work within the Road and Footway

All work carried out on assets which are under Council ownership or will revert to the ownership, care, control or management of Council in connection with the *development* to which this consent relates must comply with Council's *Specification for Roadworks*, *Drainage and Miscellaneous Works* dated January 2003.

The *owner*, *principal contractor* or *owner builder* must meet all costs associated with such works.

This condition does not set aside the need to obtain relevant approvals under the *Roads Act* 1993 or *Local Government Act* 1993 for works within Roads and other public places.

Note: A copy of Council's "Specification for Roadworks, Drainage and Miscellaneous Works" can be down loaded free of charge from Council's website www.woollahra.nsw.gov.au Standard Condition: E24

E.21 Waste minimisation and management – Demolition

In order to maximise resource recovery and minimise residual waste from demolition activities:

- the provisions of the Site Waste Minimisation and Management Plan (SWMMP) are to be implemented at all times during the course of the work
- an area is to be allocated for the storage of materials for use, recycling and disposal (giving consideration to slope, drainage, location of waterways, stormwater outlets, vegetation and access and handling requirements)
- provide separate collection bins and/or areas for the storage of residual waste
- clearly 'signpost' the purpose and content of the bins and/or storage areas
- implement measures to prevent damage by the elements, odour, health risks and windborne litter
- minimise site disturbance, limiting unnecessary excavation

When implementing the SWMMP the applicant must ensure:

- footpaths, public reserves and street gutters are not used as places to store demolition waste or materials of any kind without Council approval
- any material moved offsite is transported in accordance with the requirements of the *Protection of the Environment Operations Act (1997)*
- waste is only transported to a place that can lawfully be used as a waste facility
- generation, storage, treatment and disposal of hazardous waste and special waste (including asbestos) is conducted in accordance with relevant waste legislation administered by the EPA and relevant Occupational Health and Safety legislation administered by WorkCover NSW
- evidence such as weighbridge dockets and invoices for waste disposal or recycling services are retained

Note: Materials that have an existing reuse or recycling market should not be disposed of in a landfill. Reuse and recycling opportunities are decreased when asbestos is not carefully removed and segregated from other waste streams.

Standard Condition: E31

E.22 Waste minimisation and management – Construction

In order to maximise resource recovery and minimise residual waste from construction activities:

- the provisions of the Site Waste Minimisation and Management Plan (SWMMP) are to be implemented at all times during the course of the work
- arrange for the delivery of materials so that materials are delivered 'as needed' to prevent the degradation of materials through weathering and moisture damage
- consider organising to return excess materials to the supplier or manufacturer
- allocate an area for the storage of materials for use, recycling and disposal (considering slope, drainage, location of waterways, stormwater outlets and vegetation)
- clearly 'signpost' the purpose and content of the storage areas
- arrange contractors for the transport, processing and disposal of waste and recycling. Ensure that all contractors are aware of the legal requirements for disposing of waste.
- promote separate collection bins or areas for the storage of residual waste
- implement measures to prevent damage by the elements, odour and health risks, and windborne litter
- minimise site disturbance and limit unnecessary excavation
- ensure that all waste is transported to a place that can lawfully be used as a waste facility

retain all records demonstrating lawful disposal of waste and keep them readily
accessible for inspection by regulatory authorities such as council, Department of
Environment and Climate Change (DECC) or WorkCover NSW
Standard Condition: E32

F. Conditions which must be satisfied prior to any occupation or use of the building (Part 4A of the Act and Part 8 Division 3 of the Regulation)

F.1 Occupation Certificate (section 109M of the Act)

A person must not commence occupation or use of the whole or any part of a new building (within the meaning of section 109H (4) of the *Act*) unless an occupation certificate has been issued in relation to the building or part.

Note: new building includes an altered portion of, or an extension to, an existing building. Standard Condition: F1

F.2 Amenity Landscaping

The *owner* or *principal contractor* must install all approved amenity landscaping (screen planting, soil stabilisation planting, etc.) prior to any occupation or use of the site.

Note: This condition has been imposed to ensure that the environmental impacts of the development are mitigated by approved landscaping prior to any occupation of the development.

Standard Condition: F6

F.3 Commissioning and Certification of Systems and Works

The *principal contractor* or *owner builder* must submit to the satisfaction of the *PCA* works-as-executed ("WAE") plans, *Compliance Certificates* and evidence of suitability in accordance with Part A2.2 of the BCA confirming that the *works*, as executed and as detailed, comply with the requirement of this consent, the *Act*, the *Regulations*, any relevant *construction certificate*, the *BCA* and relevant *Australian Standards*.

Works-as-executed ("WAE") plans, *Compliance Certificates* and evidence of suitability in accordance with Part A2.2 of the BCA must include but may not be limited to:

- a) Certification from the supervising professional engineer that the requirement of the Geotechnical / Hydrogeological conditions and report recommendations were implemented and satisfied during development work.
- b) All flood protection measures.
- c) All garage/car park/basement car park, driveways and access ramps comply with Australian Standard AS 2890.1 "Off-Street car parking."
- d) All stormwater drainage and storage systems.
- e) All mechanical ventilation systems.
- f) All hydraulic systems.
- g) All structural work.
- h) All acoustic attenuation work.
- i) All waterproofing.
- Such further matters as the *Principal Certifying Authority* may require.

Note: This condition has been imposed to ensure that systems and works as completed meet *development standards* as defined by the *Act*, comply with the BCA, comply with this consent and so that a public record of works as execute is maintained.

Note: The *PCA* may require any number of WAE plans, certificates, or other evidence of suitability as necessary to confirm compliance with the *Act*, *Regulation*, Development Standards, *BCA*, and relevant *Australia Standards*. As a minimum WAE plans and certification is required for stormwater drainage and detention, mechanical ventilation work, hydraulic services (including but not limited to fire services).

Note: The *PCA* must submit to Council, with any *Occupation Certificate*, copies of works-as-executed ("WAE") plans, *Compliance Certificates* and evidence of suitability in accordance with Part A2.2 of the *BCA* upon which the *PCA* has relied in issuing any *Occupation Certificate*.

Standard Condition: F7

F.4 Commissioning and Certification of Public Infrastructure Works

The *principal contractor* or *owner builder* must submit, to the satisfaction of Woollahra Municipal Council, certification from a *professional engineer* that all public infrastructure works have been executed in compliance with this consent and with Council's *Specification for Roadworks, Drainage and Miscellaneous Works* dated January 2003.

The certification must be supported by closed circuit television / video inspection provided on DVD of all stormwater drainage together with Works As Executed engineering plans and a survey report detailing all finished reduced levels.

Standard Condition: F9

F.5 State Environmental Planning Policy 65 – Design Verification Statement

Pursuant to clause 154A of the *Regulation* a *Certifying Authority* must not issue an *Occupation Certificate* to authorise a person to commence occupation or use of residential flat development unless the certifying authority has received a design verification from a *qualified designer*, being a statement in which the *qualified designer* verifies that the development as shown in the plans and specifications in respect of which the construction certificate was issued, having regard to the design quality principles set out in Part 2 of State Environmental Planning Policy No 65—Design Quality of Residential Flat Development.

Note: Although a *Certifying Authority* may pursuant to clause 161(2) of the Regulation be satisfied to any matter that relates to the external finish of a building clause 154A of the Regulation overrides the *Certifying Authority's* powers under clause 161(2).

Note: Qualified designer means a person registered as an architect in accordance with the <u>Architects Act 1921</u>.

Standard Condition: F10

F.6 Street Numbering

The development must be provided with street and sole occupancy unit numbers determined by Council. This condition has been imposed to ensure that emergency services, utility services, and the general public are able to clearly and readily locate any property. Further, this condition has been imposed to protect the integrity of street numbering and land information.

Note: Applications for the allocation of street and sole occupancy unit numbers should be made together with any application for a strata certificate or Torrens or community title subdivision certificate. Council will determine at its discretion in accordance with its policy street numbers and street addresses that best suit the public interest.

Standard Condition: F11

F.7 Letter Box(es)

All letter boxes must be constructed and located in accordance with AS/NZS 4253:1994 Mailboxes and to Australia Post's satisfaction.

Note: This condition has been imposed to ensure that mail can be delivered to occupiers of the site. Standard Condition: F12

F.8 Swimming and Spa Pools – Permanent Child Resistant Barriers and other matters

Prior to any occupation or use of the development and prior to filling any swimming pool as defined by the *Swimming Pool Act* 1992:

- a) Permanent child-resistant barriers must be installed in compliance with the *Swimming Pools Act* 1992.
- b) The *Principal Contractor* or *owner* must apply for and obtain a Compliance Certificate under section 24 of the *Swimming Pools Act* 1992.
- c) Public Pools must comply with the NSW Health Public Swimming Pool and Spa Pool Guidelines in force at that time and private pools are encouraged to comply with the same standards as applicable.
- d) Water recirculation and filtration systems must be installed in compliance with AS 1926.3-2003: Swimming pool safety Water recirculation and filtration systems.

Backwash must be discharged to the sewer in compliance with clause 10.9 (Figure 10.2) of AS/NZS 3500.2.2:1996:

- a) Water recirculation and filtration systems must be connected to the electricity supply by a timer that limits the systems operation such that it does not operate:
- b) before 8 am or after 8 pm on any Sunday or public holiday or before 7 am or after 8 pm on any other day.

Note: The NSW Health Public Swimming Pool and Spa Pool Guidelines can be down loaded free from: http://www.health.nsw.gov.au/public-health/ehb/general/pools/poolguidelines.pdf
Standard Condition: F13

G. Conditions which must be satisfied prior to the issue of any Subdivision Certificate

G.1 Land Subdivision Certificate (s109J of the Act)

A plan of subdivision cannot be registered under the <u>Conveyancing Act 1919</u> unless a subdivision certificate has been issued for the subdivision. The person with the benefit of this consent must submit to Council an application for a Subdivision Certificate demonstrating compliance with section 109J of the Act.

No Subdivision Certificate must be issued until the linen plan of subdivision detailing the provision of all required easements and right of ways or the like to be registered upon the title of each lot to be so benefited or burdened has been submitted to Council.

Standard Condition: G1

G.2 Strata Title Subdivision Certificate (s37 & s37A of the Strata Schemes (Freehold Development) Act 1973)

In addition to the statutory requirements of the Strata Schemes (Freehold Development Act 1973) a *Strata Certificate* must not be issued which would have the effect of:

- a) Transferring to any strata unit entitlement, any areas of common property shown upon the approved Development Application plans,
- b) Transferring to any strata unit entitlement, any visitor parking spaces, or

c) Creating any unit entitlement to any car parking spaces not associated with an occupiable unit entitlement within the strata plan.

Note: This condition has been imposed to ensure that: (a) common property is not alienated from the strata scheme and assigned to any one or more strata lots, (b) visitor parking is not alienated from the strata scheme and assigned to any one or more strata lots such that visitors would be restricted from lawful access and use of required visitor parking, (c) parking spaces are not strata subdivided as separate strata lots which may be sold with full strata title rights as a parking space lot, reducing available parking to strata lots and visitors required to reduce demand for on-street public parking. Standard Condition: G2

G.3 Electricity Substations – Dedication as road and/or easements for access

If an electricity substation, is required on the site the owner must dedicate to the appropriate energy authority (to its satisfaction), free of cost, an area of land adjoining the street alignment to enable an electricity substation to be established. The size and location of the electricity substation is to be in accordance with the requirements of the appropriate energy authority and Council. The opening of any access doors are not to intrude onto the public road (footway or road pavement).

Documentary evidence of compliance, including correspondence from the energy authority is to be provided to the *Principal Certifying Authority* prior to issue of the Construction Certificate detailing energy authority requirements.

The Accredited Certifier must be satisfied that the requirements of energy authority have been met prior to issue of the Construction Certificate.

Where an electricity substation is provided on the site adjoining the road boundary, the area within which the electricity substation is located must be dedicated as public road. Where access is required across the site to access an electricity substation an easement for access across the site from the public place must be created upon the linen plans burdening the subject site and benefiting the Crown in right of New South Wales and any Statutory Corporation requiring access to the electricity substation.

Standard Condition: G4

H. Conditions which must be satisfied prior to the issue of a Final Occupation Certificate (s109C(1)(c))

H.1 Road Works (including footpaths)

The following works must be completed to the satisfaction of Council, in compliance with Council's "Specification for Roadworks, Drainage and Miscellaneous Works" dated January 2003 unless expressly provided otherwise by these conditions at the *principal contractor's* or *owner's* expense:

- a) Stormwater pipes, pits and connections to public stormwater systems within the *road*;
- b) Driveways and vehicular crossings within the *road*;
- c) Removal of redundant driveways and vehicular crossings;
- d) New footpaths within the *road*;
- e) Relocation of existing power/light pole
- f) relocation/provision of street signs
- g) New or replacement street trees;

- h) New footway verges, where a grass verge exists, the balance of the area between the footpath and the kerb or site boundary over the full frontage of the proposed development must be turfed. The grass verge must be constructed to contain a uniform minimum 75mm of friable growing medium and have a total cover of turf predominant within the street.
- i) New or reinstated kerb and guttering within the *road*; and
- j) New or reinstated road surface pavement within the *road*.

Note: Security held by Council pursuant to section 80A(6) of the Act will not be release by Council until compliance has been achieved with this condition. An application for refund of security must be submitted with the *Final Occupation Certificate* to Council. This form can be downloaded from Council's website www.woollahra.nsw.gov.au or obtained from Council's customer service centre. Standard Condition: H13

H.2 Dilapidation Report for public infrastructure works

The *Principal Contractor* must submit a follow up dilapidation report, prepared by a *professional engineer*, on Council's infrastructure within and near the development site to Council upon completion of the work.

The Final Occupation Certificate must not be issued until Council's Civil Works Engineer is satisfied that the works have been satisfactorily completed and the PCA has been provided with correspondence from Council to this effect.

The dilapidation report must include:

- a) Photographs showing any existing damage to the road pavement fronting the site,
- b) Photographs showing any existing damage to the kerb and gutter fronting the site,
- c) Photographs showing any existing damage to the footway including footpath pavement fronting the site,
- d) Photographs showing any existing damage to retaining walls within the footway or road, and
- e) Closed circuit television/video inspection (in DVD format) of public stormwater drainage systems fronting, adjoining or within the site, and
- f) The full name and signature of the professional engineer.

The reports are to be supplied in both paper copy and electronic format in Word. Photographs are to be in colour, digital and date stamped.

The dilapidation report must specify (with supporting photographic/DVD evidence) the exact location and extent of any damaged or defective public infrastructure. If the required report is not submitted then Council will assume any damage to any infrastructure in the immediate vicinity of the site was caused by the principle contractor and owner carrying out work under this consent.

Note: If the Principal Contractor fails to submit the dilapidation report required by this condition and damage is occasioned to public assets adjoining the site Council will deduct from security any costs associated with remedying, repairing or replacing damaged public infrastructure. Nothing in this condition prevents Council making any claim against security held for this purpose.

Standard Condition: H14

H.3 Positive Covenant & Works-As-Executed certification of stormwater systems

On completion of construction work, stormwater drainage works are to be certified by a *professional engineer* with Works-As-Executed drawings supplied to the *PCA* detailing:

- a) Compliance with conditions of development consent relating to stormwater;
- b) The structural adequacy of the On-Site Detention system (OSD);
- c) That the works have been constructed in accordance with the approved design and will provide the detention storage volume and attenuation in accordance with the submitted calculations;
- d) Pipe invert levels and surface levels to Australian Height Datum;
- e) Contours indicating the direction in which water will flow over land should the capacity of the pit be exceeded in a storm event exceeding design limits.
- f) A positive covenant pursuant to Section 88E of the *Conveyancing Act* 1919 must be created on the title of the subject property, providing for the indemnification of Council from any claims or actions and for the on-going maintenance of the on-site-detention system and/or absorption trenches, including any pumps and sumps incorporated in the development. The wording of the Instrument must be in accordance with Council's standard format and the Instrument must be registered at the Land Titles Office.

Note: The required wording of the Instrument can be downloaded from Council's web site www.woollahra.nsw.gov.au. The PCA must supply a copy of the WAE Plans to Council together with the *Final Occupation Certificate*. The *Final Occupation Certificate* must not be issued until this condition has been satisfied.

Standard Condition: H20

H.4 Fulfillment of BASIX commitments – Clause 154B of the Regulation

All BASIX commitments must be effected in accordance with the BASIX Certificate No. <172097M_02>.

Note: Clause 154B(2) of the Environmental Planning & Assessment Regulation 2000 provides: "A *certifying authority* must not issue a final occupation certificate for a BASIX affected building to which this clause applies unless it is satisfied that each of the commitments whose fulfilment it is required to monitor has been fulfilled."

Standard Condition: H7

H.5 Landscaping

All landscape work including all planting must be completed by the *principal contractor* or *owner* in compliance with the approved landscape plan, arborist report, transplant method statement and tree management plan. The *principal contractor* or *owner* must provide to *PCA* a works-as-executed landscape plan and certification from a qualified landscape architect/designer, horticulturist and/or arborist as applicable to the effect that the works as completed comply with this consent.

Note: This condition has been imposed to ensure that all Landscaping work is completed prior to the issue of the *Final Occupation Certificate*.

Standard Condition: H9

I. Conditions which must be satisfied during the ongoing use of the development

I.1 Maintenance of BASIX commitments

All BASIX commitments must be maintained in accordance with the BASIX Certificate No. <172097M_02>

Note: This condition affects successors in title with the intent that environmental sustainability measures must be maintained for the life of development under this consent.

Standard Condition: 17

I.2 Maintenance of Landscaping

All landscaping must be maintained in general accordance with this consent.

This condition does not prohibit the planting of additional trees or shrubs subject that they are native species endemic to the immediate locality.

This condition has been imposed to ensure that the landscaping design intent is not eroded over time by the removal of landscaping or inappropriate exotic planting.

Note: This condition also acknowledges that development consent is not required to plant vegetation and that over time additional vegetation may be planted to replace vegetation or enhance the amenity of the locality. Owners should have regard to the amenity impact of trees upon the site and neighbouring land. Further, drought proof vegetation being native species endemic to the immediate locality is encouraged. Suggested native species endemic to the immediate locality are listed in the Brochure Titled "Local Native Plants for Sydney's Eastern Suburbs" published by Woollahra, Waverley, Randwick and Botany Bay Councils.

Standard Condition: 18

I.3 Swimming and Spa Pools – Maintenance

Swimming and Spa Pools must be maintained:

- a) In compliance with the *Swimming Pools Act* 1992 with regard to the provision of childresistant barriers and resuscitation signs;
- b) In compliance with the NSW Health "Public Swimming Pool and Spa Pool Guidelines" in force at that time. Private pools are encouraged to comply with the same standards as applicable;
- c) In compliance with AS 1926.3-2003:Swimming pool safety Water recirculation and filtration systems;
- d) With backwash being discharged to the sewer in compliance with clause 10.9 (Figure 10.2) of AS/NZS 3500.2.2:1996, and
- e) With a timer that limits the recirculation and filtration systems operation such that it does not emit noise that can be heard within a habitable room in any other residential premises (regardless of whether any door or window to that room is open):
 - Before 8 am or after 8 pm on any Sunday or public holiday, or
 - Before 7 am or after 8 pm on any other day.

Note: Child-resistant barriers, resuscitation signs, recirculation and filtration systems and controls systems require regular maintenance to ensure that life safety, health and amenity standards are maintained.

Note: The NSW Health Public Swimming Pool and Spa Pool Guidelines can be down loaded free from: http://www.health.nsw.gov.au/public-health/ehb/general/pools/poolguidelines.pdfhttps://www.health.nsw.gov.au/public-health/ehb/general/pools/poolguidelines.pdfhttps://www.health.nsw.gov.au/public-health/ehb/general/pools/poolguidelines.pdfhttps://www.health.nsw.gov.au/public-health/ehb/general/pools/poolguidelines.pdf

I.4 On-going maintenance of the on-site-detention system

The Owner(s) must in accordance with this condition and any positive covenant:

- a) Permit stormwater to be temporarily detained by the system;
- b) Keep the system clean and free of silt rubbish and debris;
- c) If the car park is used as a detention basin, a weather resistant sign must be maintained in a prominent position in the car park warning residents that periodic inundation of the car park may occur during heavy rain;
- d) Maintain renew and repair as reasonably required from time to time the whole or part of the system so that it functions in a safe and efficient manner and in doing so complete the same within the time and in the manner reasonably specified in written notice issued by the Council;
- e) Carry out the matters referred to in paragraphs (b) and (c) at the Owners expense;
- f) Not make any alterations to the system or elements thereof without prior consent in writing of the Council and not interfere with the system or by its act or omission cause it to be interfered with so that it does not function or operate properly;
- g) Permit the Council or its authorised agents from time to time upon giving reasonable notice (but at anytime and without notice in the case of an emergency) to enter and inspect the land with regard to compliance with the requirements of this covenant;
- h) Comply with the terms of any written notice issued by Council in respect to the requirements of this clause within the time reasonably stated in the notice;
- i) Where the Owner fails to comply with the Owner's obligations under this covenant, permit the Council or its agents at all times and on reasonable notice at the Owner's cost to enter the land with equipment, machinery or otherwise to carry out the works required by those obligations;
- j) Indemnify the Council against all claims or actions and costs arising from those claims or actions which Council may suffer or incur in respect of the system and caused by an act or omission by the Owners in respect of the Owner's obligations under this condition.

This condition has been imposed to ensure that owners are aware of require maintenance requirements for their stormwater systems.

Note: This condition is supplementary to the owner(s) obligations and Council's rights under any positive covenant

.Standard Condition: I12

I.5 Noise Control

The use of the premises must not give rise to the transmission of *offensive noise* to any place of different occupancy. *Offensive noise* is defined in the *Protection of the Environment Operations Act* 1997.

This condition has been imposed to protect the amenity of the neighbourhood.

Note: Council will generally enforce this condition in accordance with the *Noise Guide for Local Government* (http://www.environment.nsw.gov.au/noise/nglg.htm) and the *Industrial Noise Guidelines* (http://www.environment.nsw.gov.au/noise/industrial.htm) publish by the Department of Environment and Conservation. Other state government authorities also regulate the *Protection of the Environment Operations Act* 1997.

Useful links:

Community Justice Centres—free mediation service provided by the NSW Government (www.cjc.nsw.gov.au).

Department of Environment and Conservation NSW, Noise Policy Section web page (www.environment.nsw.gov.au/noise).

New South Wales Government Legislation home page for access to all NSW legislation, including the *Protection of the Environment Operations Act 1997* and the Protection of the Environment Noise Control Regulation 2000 (www.legislation.nsw.gov.au).

Australian Acoustical Society—professional society of noise-related professionals (www.acoustics.asn.au/index.php).

Association of Australian Acoustical Consultants—professional society of noise related professionals (www.aaac.org.au).

Department of Gaming and Racing - (<u>www.dgr.nsw.gov.au</u>). Standard Condition: I50

I.6 Noise from mechanical plant and equipment

The noise level measured at any boundary of the site at any time while the mechanical plant and equipment is operating must not exceed the *background noise level*. Where noise sensitive receivers are located within the site, the noise level is measured from the nearest strata, stratum or community title land and must not exceed *background noise level* at any time.

The *background noise level* is the underlying level present in the ambient noise, excluding the subject noise source, when extraneous noise is removed.

This condition has been imposed to protect the amenity of the neighbourhood.

Note: Words in this condition have the same meaning as in the:

NSW Industrial Noise Policy (http://www.environment.nsw.gov.au/resources/ind_noise.pdf) ISBN 0731327152, dated January 2000, and

Noise Guide for Local Government (http://www.environment.nsw.gov.au/noise/nglg.htm)

ISBN 1741370671, dated December 2004.

Standard Condition: I53

J. Miscellaneous Conditions

No condition

K. Advisings

K.1 Criminal Offences – Breach of Development Consent & Environmental laws

Failure to comply with this development consent and any condition of this consent is a **criminal offence.** Failure to comply with other environmental laws is also a criminal offence.

Where there is any breach Council may without any further warning:

- a) Issue Penalty Infringement Notices (On-the-spot fines);
- b) Issue notices and orders;
- c) Prosecute any person breaching this consent; and/or
- d) Seek injunctions/orders before the courts to restrain and remedy any breach.

Warnings as to potential maximum penalties

Maximum Penalties under NSW Environmental Laws include fines up to \$1.1 Million and/or custodial sentences for serious offences.

Warning as to enforcement and legal costs

Should Council have to take any action to enforced compliance with this consent or other environmental laws Council's policy is to seek from the Court appropriate orders requiring the payments of its costs beyond any penalty or remedy the Court may order.

This consent and this specific advice will be tendered to the Court when seeking costs orders from the Court where Council is successful in any necessary enforcement action.

Note: The payment of environmental penalty infringement notices does not result in any criminal offence being recorded. If a penalty infringement notice is challenged in Court and the person is found guilty of the offence by the Court, subject to section 10 of *the Crimes (Sentencing Procedure) Act* 1999, a criminal conviction is recorded. The effect of a criminal conviction beyond any fine is serious. You can obtain further information from the following web sites:

http://www.theshopfront.org/documents/ConvictionsCriminalRecords.pdf and the Attorney General's www.agd.nsw.gov.au.
Standard Advising: K1

K.2 Dial before you dig



The *principal contractor*, *owner builder* or any person digging may be held financially responsible by the asset owner should they damage underground pipe or cable networks. Minimise your risk and Dial 1100 Before You Dig or visit www.dialbeforeyoudig.com.au.

When you contact Dial Before You Dig, you will be sent details of all Dial Before You Dig members who have underground assets in the vicinity of your proposed excavation.

Standard Advising: K2

K.3 Builders Licences and Owner Builders Permits

Section 81A of the *Act* requires among other matters that the person having the benefit of the development consent, if not carrying out the work as an **owner-builder**, must appointed a *principal contractor* for residential building work who must be the holder of a contractor licence.

Further information can be obtained from the NSW Office of Fair Trading website about how you obtain an owner builders permit or find a principal contractor (builder): http://www.dft.nsw.gov.au/building.html .

The Owner(s) must appoint the PCA. The PCA must check that Home Building Act insurance is in place before the commencement of building work. The Principal Contractor (Builder) must provide the Owners with a certificate of insurance evidencing the contract of insurance under the Home Building Act 1989 for the residential building work.

Standard Condition: K5

K.4 Building Standards - Guide to Standards and Tolerances

The PCA does not undertake detailed quality control inspections and the role of the PCA is primarily to ensure that the development proceeds in accordance with this consent, Construction Certificates and that the development is fit for occupation in accordance with its classification under the Building Code of Australia. Critical Stage Inspections do not provide the level of supervision required to ensure that the minimum standards and tolerances specified by the "Guide to Standards and Tolerances©" ISBN 0 7347 6010 8 are achieved.

The quality of any development is a function of the quality of the *principal contractor's* or *owner builder's* supervision of individual contractors and trades on a daily basis during the development. The PCA does not undertake this role.

The NSW Office of Fair Trading have published a "Guide to Standards and Tolerances©" ISBN 0734760108. The guide can be obtained from the Office of Fair Trading by calling 13 32 20 or by Fax: 96198618 or by post to: Marketing Branch, PO Box 972, Parramatta NSW 2124.

The Guide can be down loaded from:

http://www.fairtrading.nsw.gov.au/pdfs/corporate/publications/dft242.pdf

Council, as the PCA or otherwise, does not adjudicate building contract disputes between the *principal contractor*, contractors and the owner.

Standard Condition: K6

K.5 Workcover requirements

The <u>Occupational Health and Safety Act 2000 No 40</u> and subordinate regulations, codes of practice and guidelines control and regulate the development industry.

Note: Further information can be obtained from Workcover NSW's website:

http://www.workcover.nsw.gov.au/Industry/Construction/default.htm or through their head office: Location: Workcover NSW, 92-100 Donnison Street, GOSFORD 2250 Postal address: WorkCover NSW, Locked Bag 2906, LISAROW 2252, Phone (02) 4321 5000, Fax (02) 4325 4145. Standard Condition: K7

K.6 Asbestos Removal, Repair or Disturbance

Anyone who removes, repairs or disturbs bonded or a friable asbestos material must hold a current removal licence from Workcover NSW.

Before starting work, a work site-specific permit approving each asbestos project must be obtained from Workcover NSW. A permit will not be granted without a current Workcover licence.

All removal, repair or disturbance of or to asbestos material must comply with:

- a) The Occupational Health and Safety Act 2000;
- b) The Occupational Health and Safety Regulation 2001;
- c) The Code of Practice for the Safe Removal of Asbestos [NOHSC: 2002 (1998)];
- d) The Guide to the Control of Asbestos Hazards in Buildings and Structures [NOHSC: 3002 (1998)] http://www.nohsc.gov.au/];
- e) The Workcover NSW Guidelines for Licensed Asbestos Removal Contractors.

Note: The Code of Practice and Guide referred to above are known collectively as the Worksafe Code of Practice and Guidance Notes on Asbestos. They are specifically referenced in the Occupational Health and Safety Regulation 2001 under Clause 259. Under the Occupational Health and Safety Regulation 2001, the Worksafe Code of Practice and Guidance Notes on Asbestos are the minimum standards for asbestos removal work. Council does not control or regulate the Worksafe Code of Practice and Guidance Notes on Asbestos. You should make yourself aware of the requirements by visiting www.workcover.nsw.gov.au or one of Workcover NSW's offices for further advice.

K.7 Lead Paint

It is beyond the scope of this consent to provide detailed information about dealing with lead paint. Painters working in an area containing lead-based paint should refer to Australian Standard AS 4361.1–1995, Guide to Lead Paint Management—Industrial Applications, or AS 4361.2–1998, Guide to Lead Paint Management—Residential and Commercial Buildings.

Industrial paints, may contain lead. Lead is used in some specialised sign-writing and artist paints, and road marking paints, and anti-corrosive paints. Lead was a major ingredient in commercial and residential paints from the late 1800s to 1970. Most Australian commercial buildings and residential homes built before 1970 contain lead paint. These paints were used both inside and outside buildings.

Lead hazards - Lead particles are released when old lead paint flakes and peels and collects as dust in ceiling, wall and floor voids. If dust is generated it must be contained. If runoff contains lead particles it must be contained. Lead is extremely hazardous, and stripping of lead-based paint and the disposal of contaminated waste must be carried out with all care. Lead is a cumulative poison and even small levels in the body can have severe effects.

Standard Advising: K9

K.8 Dividing Fences

The erection of dividing fences under this consent does not affect the provisions of the *Dividing Fences Act* 1991. Council does not adjudicate civil disputes relating to the provision of, or payment for, the erection of dividing fences.

Note: Further information can be obtained from the NSW Department of Lands -

http://www.lands.nsw.gov.au/LandManagement/Dividing+Fences.htm. Community Justice Centres provide a free mediation service to the community to help people resolve a wide range of disputes, including dividing fences matters. Their service is free, confidential, voluntary, timely and easy to use. Mediation sessions are conducted by two impartial, trained mediators who help people work together to reach an agreement. Over 85% of mediations result in an agreement being reached. Mediation sessions can be arranged at convenient times during the day, evening or weekends. Contact the Community Justice Centre either by phone on 1800 671 964 or at http://www.cjc.nsw.gov.au/. Standard Advising: K10

K.9 Appeal

Council is always prepared to discuss its decisions and, in this regard, please do not hesitate to contact Mr T Wong, Assessment Officer, on (02) 9391 7158

However, if you wish to pursue your rights of appeal in the Land & Environment Court you are advised that Council generally seeks resolution of such appeals through a Section 34 Conference, site hearings and the use of Court Appointed Experts, instead of a full Court hearing.

This approach is less adversarial, it achieves a quicker decision than would be the case through a full Court hearing and it can give rise to considerable cost and time savings for all parties involved. The use of the Section 34 Conference approach requires the appellant to agree, in writing, to the Court appointed commissioner having the full authority to completely determine the matter at the conference.

Standard Condition: K14

K.10 Release of Security

An application must be made to Council by the person who paid the security for release of the securities held under section 80A of the *Act*.

The securities will not be released until a *Final Occupation Certificate* has lodged with Council, Council has inspected the site and Council is satisfied that the public works have been carried out to Council's requirements. Council may use part or all of the security to complete the works to its satisfaction if the works do not meet Council's requirements.

Council will only release the security upon being satisfied that all damage or all works, the purpose for which the security has been held have been remedied or completed to Council's satisfaction as the case may be.

Council may retain a portion of the security to remedy any defects in any such public work that arise within 6 months after the work is completed.

Upon completion of each section of road, drainage and landscape work to Council's satisfaction, 90% of the Bond monies held by Council for these works will be released upon application. 10% may be retained by Council for a further 6 month period and may be used by Council to repair or rectify any defects or temporary works during the 6 month period.

Note: The Application for Refund of Security form can be downloaded from http://www.woollahra.nsw.gov.au/pdf/Forms/Planning/RefundofSecurity.pdf Standard Condition: K15

K.11 Recycling of Demolition and Building Material

It is estimated that building waste, including disposable materials, resulting from demolition, excavation, construction and renovation, accounts for almost 70% of landfill. Such waste is also a problem in the generation of dust and the pollution of stormwater. Council encourages the recycling of demolition and building materials.

Standard Condition: K17

K.12 Model

If you submitted a model with the application it must be collected from the Council offices within fourteen (14) days of the date of this determination. Models not collected will be disposed of by Council.

Standard Condition: K21 (Autotext KK21)

K.13 Dilapidation Report Condition

Please note the following in relation to the condition for a dilapidation report:

- a) The dilapidation report will be made available to affected property owners on requested and may be used by them in the event of a dispute relating to damage allegedly due to the carrying out of the development.
- b) This condition cannot prevent neighbouring buildings being damaged by the carrying out of the development.
- c) Council will not be held responsible for any damage which may be caused to adjoining buildings as a consequence of the development being carried out.
- d) Council will not become directly involved in disputes between the Developer, its contractors and the owners of neighbouring buildings.
- e) In the event that access for undertaking the dilapidation survey is denied the applicant is to demonstrate in writing to the satisfaction of the Council that all reasonable steps were taken to obtain access to the adjoining property. The dilapidation report will need to be based on a survey of what can be observed externally.

 Standard Advising: K23

K.14 Roads Act Application

Works or structures over, on or under public roads or footpaths are subject to Sections 138, 139 & 218 of the *Roads Act* 1993 and specifically:

- Construction of driveways and/or new or alterations to footpath paving
- Alteration and/or extension to Council drainage infrastructure
- Alteration and/or addition of retaining walls
- Pumping of water to Council's roadway
- Installation of soil/rock anchors under the roadway

An "Application to carry out works in a Public Road" form must be completed and lodged, with the Application fee, at Council's Customer Services counter. Detailed plans and specifications of all works (including but not limited to structures, road works, driveway crossings, footpaths and stormwater drainage etc) within existing roads, must be attached, submitted to and approved by *Council* under Section 138 of the *Roads Act* 1993, before the issue of any *Construction Certificate*.

Detailed engineering plans and specifications of the works required by this Condition must accompany the Application form. The plans must clearly show the following:

- Engineering drawings (plan, sections and elevation views) and specifications of the footpath, driveways, kerb & gutter, new gully pit showing clearly the connection point of site outlet pipe(s). Note, the connection drainage lines must be as direct as possible and generally run perpendicular to the kerb alignment.
- Engineering drawings of the new drainage line to be constructed joining the new and existing drainage pits including services.

All driveways must include a design longitudinal surface profile for the proposed driveway for assessment. The driveway profile is to start from the road centreline and be along the worst case edge of the proposed driveway. Gradients and transitions must be in accordance with Clause 2.5.3, 2.6 of AS 2890.1 – 2004, Part 1 – Off-street car parking. The driveway profile submitted to Council must be to (1:25) scale (for template checking purposes) and contain all relevant details: reduced levels, proposed grades and distances.

The existing footpath level and grade at the street alignment of the property must be maintained unless otherwise specified by *Council*. Your driveway levels are to comply with AS2890.1 and Council's Standard Drawings. There may be occasions where these requirements conflict with your development and you are required to carefully check the driveway/garage slab and footpath levels for any variations.

Note: any adjustments required from the garage slab and the street levels are to be carried out internally on private property

Drainage design works must comply with the Council's draft Development Control Plan Stormwater Drainage Management (Draft Version 1.1, Public Exhibition Copy dated 14 December 2006), and

Temporary ground anchors may be permitted, in accordance with Council's "Rock Anchor Policy".

All public domain works must comply with Council's "Specification for Roadworks, Drainage and Miscellaneous Works" dated January 2003 unless expressly provided otherwise by these conditions. This specification and the application form can be downloaded from www.woollahra.nsw.gov.au.

Note: To ensure that this work is completed to Council's satisfaction, this consent by separate condition, may impose one or more Infrastructure Works Bonds.

Note: When a large *Roads Act* is required, then four (4) weeks is to be allowed for assessment.

Note: *Road* has the same meaning as in the *Roads Act* 1993.

Note: The intent of this condition is that the design of the road, footpaths, driveway crossings and public stormwater drainage works must be detailed and approved prior to the issue of any *Construction Certificate*. Changes in levels may arise from the detailed design of buildings, road, footpath, driveway crossing grades and stormwater. Changes required under *Road Act* 1993 approvals may necessitate design and levels changes under this consent. This may in turn require the applicant to seek to amend this consent.

Standard Advising: K24

Note: In accordance with section 375A of the Local Government Act a Division of votes is recorded on this planning matter.

For the Recommendation Against the Recommendation

Councillor Boskovitz
Councillor Cavanagh
Councillor Shapiro
Councillor Edelman
Councillor Zeltzer
Councillor Carmichael
Councillor Howe
Councillor Medcraft
Councillor Wynne
Councillor Young
Councillor Jarnason
Councillor Plater
Councillor Shoebridge
Councillor Grieve

Councillor Petrie

8/7

Item No: R2 Recommendation to Council

Subject: 1 Ray Avenue, Vaucluse - Section 96 Application – Proposed

modification minor internal alterations to approved roof terrace –

31/8/2009

Author: Caroline Owen – Assessment Officer

File No: DA848/2008 Part 2

Reason for Report: In accordance with Council's meeting procedures and policy this matter is

referred to full Council due to a substantive change of the Committee's

recommendation to the Officer's recommendation.

Note: Late correspondence was tabled by Anton Alfred (2 pieces) and Laura Reid.

Motion moved by Councillor Young Seconded by Councillor Shapiro

That the original staff recommendation to the Development Control Committee of the 7 December 2009, for approval subject to conditions be adopted.

Amendment moved by Councillor Howe Seconded by Councillor Edelman

That the recommendation of the Development Control Committee of the 7 December 2009 be adopted.

Amendment was put and lost. Motion was put and carried.

(Young/Shapiro)

14/23 Resolved: Pursuant to Section 96 of the Environmental Planning and Assessment Act, 1979

THAT Council, as the consent authority, modify development consent to Development Application No. 848/2008 part 2 for Section 96 Modification on land at 1 Ray Avenue Vaucluse, in the following manner:

Existing Condition C.1 is amended to read:

C.1 Modification of details of the development (s80A(1)(g) of the Act)

The *approved plans* must be amended and the *Construction Certificate* plans and specification, required to be submitted to the *Certifying Authority* pursuant to clause 139 of the *Regulation*, must detail:

1. The roof top planter box must be planted with a species which does not grow to a height greater than 400mm at full maturity to ensure the planting does not exceed the height of the roof terrace balustrades (RL 88.20) and protect iconic views from No. 1A Nulla Street.

2. The southern terrace is to be reduced in size by the erection of an east west balustrade setback 1m from the southern wall of the bathroom and returning in a southerly direction in line with the eastern wall of the library. The western balustrade of the roof terrace is to extend to meet the southern balustrade.

The remainder of the roof area south of the attic level living space is non-trafficable.

3. The 1m high 'privacy wall' and new planter box along the southern elevation at attic level and the western balustrade to the non trafficable roof area must be deleted.

This condition has been imposed to protect the privacy of the private open space of No. 37 New South Head Road and to minimise the impact on views from No.1A Nulla Street.

Note: The effect of this condition is that it requires design changes and/or further information to be provided with the *Construction Certificate* drawings and specifications to address specific issues identified during assessment under section 79C of the *Act*.

Note: Clause 146 of the *Regulation* prohibits the issue of any *Construction Certificate* subject to this condition unless the *Certifying Authority* is satisfied that the condition has been complied with.

Note: Clause 145 of the *Regulation* prohibits the issue of any *Construction Certificate* that is inconsistent with this consent.

Standard Condition: C4

New Conditions

A.5 Approved Amended (s96) Plans and supporting documents

Those acting upon or under this amended consent must carry out all work and maintain the use and works in accordance with the approved plans and supporting documents listed in the original consent, as amended by the amended approved plans and supporting documents as submitted by the Applicant and to which is affixed a Council stamp "Approved Plans" listed below otherwise than modified by further condition(s). Where the plans relate to amendments, alterations or additions only those works shown in colour or highlighted are approved.

Reference	Description	Author/Drawn	Date(s)
DA02, DA03, DA04, DA05, DA06, DA07 & DA08 All Issue B	Architectural Plans	G Design	20/08/09

Note: These plans and supporting documentation may be subject to conditions modifying the development imposed under section 80A(1)(g) of the *Act* (refer to conditions which must be satisfied prior to the issue of any *Construction Certificate*.)

Standard Condition: A6

A.6 Development Consent is not granted in relation to these matters

This approval does not give consent for any external chimney flue above the roof of the attic floor level. A separate Development Consent or Complying Development Certificate and Part 4A Certificates, as appropriate, will need to be obtained prior to such development work commencing.

Standard Condition: A9

C.6 Acoustic Certification of Mechanical Plant & Equipment

The *Construction Certificate* plans and specification required to be submitted pursuant to clause 139 of the *Regulation* must be accompanied by a certificate from a *professional engineer* (acoustic engineer) certifying that the noise level measured at any boundary of the site at any time while the proposed mechanical plant and equipment is operating will not exceed the *background noise level*. Where noise sensitive receivers are located within the site, the noise level is measured from the nearest strata, stratum or community title land and must not exceed *background noise level*, at any time.

The *background noise level* is the underlying level present in the ambient noise, excluding the subject noise source, when extraneous noise is removed.

Where sound attenuation is required this must be detailed.

Note: Further information including lists of Acoustic Engineers can be obtained from:

- **1. Australian Acoustical Society**—professional society of noise-related professionals (www.acoustics.asn.au /index.php).
- **2. Association of Australian Acoustical Consultants**—professional society of noise related professionals (www.aaac.org.au). Standard Condition: C62

C.7 Stormwater discharge to existing Stormwater Drainage System (Clause 25(2) WLEP 1995)

The *Construction Certificate* plans and specifications required by clause 139 of the *Regulation*, must detail:

- a) The location of the existing *Stormwater Drainage System* including all pipes, inspection openings, surface drains, pits and their discharge location,
- b) The state of repair of the existing Stormwater Drainage System,
- c) Any remedial works required to upgrade the existing *Stormwater Drainage System* to comply with the BCA,
- d) Any remedial works required to upgrade the existing *Stormwater Drainage System* crossing the footpath and any new kerb outlets,
- e) Any new Stormwater Drainage System complying with the BCA,
- f) Interceptor drain(s) at the site boundary to prevent stormwater flows from the site crossing the footpath,
- g) Any rainwater tank (See **Note** below) required by BASIX commitments including their overflow connection to the *Stormwater Drainage System*, and
- h) General compliance with the Council's draft Development Control Plan Stormwater Drainage Management (Draft Version 1.1, Public Exhibition Copy dated 14/12/2006)

Where any new *Stormwater Drainage System* crosses the footpath area within any road, separate approval under section 138 of the *Roads Act* 1993 must be obtained from Council for those works prior to the issue of any *Construction Certificate*.

All Stormwater Drainage System work within any road or public place must comply with Woollahra Municipal Council's Specification for Roadworks, Drainage and Miscellaneous Works dated January 2003.

Note: Clause F1.1 of Volume 1 and Part 3.1.2 of Volume 2 of the BCA provide that stormwater drainage complying with AS/NZS 3500.3 Plumbing and drainage - Part 3: Stormwater drainage is deemed-to-satisfy the BCA. Council's specifications apply in relation to any works with any road or public place.

Note: The collection, storage and use of rainwater is to be in accordance with *Standards Australia HB230-2008* "Rainwater Tank Design and Installation Handbook".

Note: Stormwater Drainage Systems must not discharge to any Sewer System. It is illegal to connect stormwater pipes and drains to the sewerage system as this can overload the system and cause sewage overflows. See:

http://www.sydneywater.com.au/Publications/Factsheets/SewerfixLookingAfterYourSewerPipes

Note: Woollahra Municipal Council's *Specification for Roadworks, Drainage and Miscellaneous Works* dated January 2003 and Council's draft Development Control Plan Stormwater Drainage Management (Draft Version 1.1, Public Exhibition Copy dated 14/12/2006) can be downloaded from Council's website: www.woollahra.nsw.gov.au

Standard Condition: C49

I.3 Noise from mechanical plant and equipment

The noise level measured at any boundary of the site at any time while the mechanical plant and equipment is operating must not exceed the *background noise level*. Where noise sensitive receivers are located within the site, the noise level is measured from the nearest strata, stratum or community title land and must not exceed *background noise level* at any time.

The *background noise level* is the underlying level present in the ambient noise, excluding the subject noise source, when extraneous noise is removed.

This condition has been imposed to protect the amenity of the neighbourhood.

Note: Words in this condition have the same meaning as in the:

NSW Industrial Noise Policy (http://www.environment.nsw.gov.au/resources/ind_noise.pdf)

ISBN 0731327152, dated January 2000, and

Noise Guide for Local Government (http://www.environment.nsw.gov.au/noise/nglg.htm)

ISBN 1741370671, dated December 2004.

Standard Condition: I53"

Note:

In accordance with section 375A of the Local Government Act a Division of votes is recorded on this planning matter.

For the Recommendation

Against the Recommendation

Councillor Boskovitz
Councillor Cavanagh
Councillor Medcraft
Councillor Shapiro

Councillor Boskovitz
Councillor Wynne
Councillor Zeltzer
Councillor Edelman

Councillor Plater
Councillor Shoebridge

Councillor Carmichael

Councillor Howe Councillor Grieve Councillor Petrie

Councillor Young
Councillor Jarnason

12/3

Item No: R3 Recommendation to Council

Subject: 376-382 New South Head Road, Double Bay – New 150 seat cinema on

the existing rooftop including new candy bar & amenities – 23/3/2009

Author: Caroline Owen – Assessment Officer

File No: DA135/2009

Reason for Report: In accordance with Council's meeting procedures and policy this matter is

referred to full Council due to the Committee being divided between the Motion and the Amendment and the Committee resolved that both the Motion and the Amendment be submitted to Council for consideration.

Note: Late correspondence was tabled by David Waghorn Council's Team Leader.

Note: The Mayor Councillor Petrie declared a Non Significant Non Pecuniary Interest in this

Item, firstly as the applicant was a former Councillor on this Council and also he has been advised that a Company associated with the General Manager of the Company that owns the property, has previously donated to the Liberal Party. Councillor Petrie had

never heard of the Company and does not believe it would affect his vote.

Note: Councillor Shapiro declared a Non Significant Non Pecuniary in this Item as she has

been advised that a Company associated with the General Manager of the Company that owns the property, has previously donated to the Liberal Party. Councillor Shapiro had

never heard of the Company and does not believe it would affect her vote.

Note: Councillor Edelman declared a Non Significant Non Pecuniary Interest in this Item as

she has been advised that a Company associated with the General Manager of the Company that owns the property, has previously donated to the Liberal Party. Councillor Edelman had never heard of the Company and does not believe it would

affect her vote.

Note: Councillor Zeltzer declared a Non Significant Non Pecuniary Interest in this Item as she

has been advised that a Company associated with the General Manager of the Company that owns the property, has previously donated to the Liberal Party. Councillor Zeltzer

had never heard of the Company and does not believe it would affect her vote.

Note: Councillor Carmichael declared a Non Significant Non Pecuniary Interest in this Item

as he has been advised that a Company associated with the General Manager of the Company that owns the property, has previously donated to the Liberal Party.

Councillor Carmichael had never heard of the Company and does not believe it would

affect his vote.

Note: Councillor Howe declared a Non Significant Non Pecuniary Interest in this Item as he

has been advised that a Company associated with the General Manager of the Company that owns the property, has previously donated to the Liberal Party. Councillor Howe

had never heard of the Company and does not believe it would affect his vote.

Note: Councillor Boskovitz declared a Non Significant Non Pecuniary Interest in this Item as

he has been advised that a Company associated with the General Manager of the Company that owns the property, has previously donated to the Liberal Party.

Councillor Boskovitz had never heard of the Company and does not believe it would

affect his vote.

(Howe/Shoebridge)

15/23 Resolved

THAT Council resolve to defer Development Application No. 135/2009 for a new 150 seat cinema on the existing rooftop, including new candy bar and amenities, on land at 376-382 New South Head Road, Double Bay to the Development Control Committee on 25 January 2010 to allow staff to undertake a supplementary report assessing the contents of the late correspondence including an assessment of the SEPP 1 Objection to FSR.

Adopted unanimously

Urban Planning Committee

Items with Recommendations from the Committee Meeting of Monday 30 November 2009 Submitted to the Council for Determination

Item No: R1 Recommendation to Council

Subject: Kiaora Lands, Double Bay: Draft LEP and DCP

Author: Allan Coker – Director Planning and Development

File No: 1064.G

Reason for Report: To obtain a decision to adopt, for the purpose of public exhibition, a draft

LEP and draft DCP for land known as Kiaora Lands in Double Bay.

Note: Late correspondence was tabled by Phillip Mason of Double Bay Residents'

Association.

Motion moved by Councillor Howe Seconded by Councillor Zeltzer

- A. THAT draft Woollahra Local Environment Plan 1995 (Amendment No. 67) for the Kiaora Lands, annexed to the report to the Urban Planning Committee on 30 November 2009, be publicly exhibited in accordance with the provisions of s.66 of the *Environmental Planning and Assessment Act* 1979.
- B. THAT the exhibition of the draft DCP be deferred pending a further report following:
 - i. a public meeting and further public consultation being held no earlier than February 2010
 - ii. that for the purpose of the above, residents be provided with both concept plans and montages showing potential development within the draft DCP,
 - iii. that further detail be provided for the purpose of public consultation on Green Star Rating Scheme, loss of mature trees and traffic generation.

Amendment moved by Councillor Plater Seconded by Councillor Shoebridge

That the exhibition of the draft DCP and LEP be deferred pending a further report following:

- i. a public meeting and further public consultation being held no earlier than February 2010,
- ii. that for the purpose of the above, residents be provided with both concept plans and montages showing potential development within the draft DCP and LEP,
- iii. that further detail be provided for the purpose of public consultation on Green Star Rating Scheme, loss of mature trees and traffic generation.

Amendment was put and lost. Motion was put and carried.

(Howe/Zeltzer)

16/23 **Resolved:**

- THAT draft Woollahra Local Environment Plan 1995 (Amendment No. 67) for the Kiaora A. Lands, annexed to the report to the Urban Planning Committee on 30 November 2009, be publicly exhibited in accordance with the provisions of s.66 of the Environmental Planning and Assessment Act 1979.
- B. THAT the exhibition of the draft DCP be deferred pending a further report following:
 - i. a public meeting and further public consultation being held no earlier than February 2010
 - that for the purpose of the above, residents be provided with both concept plans and ii. montages showing potential development within the draft DCP,
 - that further detail be provided for the purpose of public consultation on Green Star iii. Rating Scheme, loss of mature trees and traffic generation.

In accordance with section 375A of the Local Government Act a Division of votes is Note: recorded on this planning matter.

Against the Recommendation Councillor Boskovitz Councillor Medcraft Councillor Cavanagh Councillor Wynne Councillor Shapiro Councillor Young Councillor Edelman Councillor Jarnason Councillor Zeltzer Councillor Plater Councillor Carmichael Councillor Shoebridge Councillor Howe Councillor Grieve Councillor Petrie

8/7

Item No: **R**2 Recommendation to Council

For the Recommendation

Subject: The Opportunity Sites and Section 62 Consultation for The Woollahra

Principal Local Environmental Plan

Author: Jacquelyne Jeffery - Team Leader Strategic Planning

1064.G Principal LEP File No:

Reason for Report: To confirm the list of sites that will be the subject of specific consultation

when Council's planners commence community consultation for

Woollahra's new Principal Local Environmental Plan under section 62 of

the Environmental Planning and Assessment Act 1979 (the Act).

(Shoebridge/Grieve)

17/23 **Resolved without debate:**

That this item be deferred to the next meeting of the Urban Planning Committee.

Matter of Urgency Urban Planning Committee

Items with Recommendations from the Committee Meeting of Monday 14 December 2009

Submitted to the Council for Determination

Item No: R1 Recommendation to Council

Subject: The Opportunity Sites and Section 62 Consultation for the Woollahra

Principal Local Environmental Plan

Author: Jacquelyne Jeffery

Team Leader - Strategic Planning

File No: 1064.G Principal LEP

Reason for Report: To endorse the recommendation of the Urban Planning Committee.

(Shoebridge/Grieve)

18/23 That in accordance with Council's Code of Meeting Practice, Item R1 of the Urban Planning Committee Meeting held on 14 December 2009 be brought forward as a Matter of Urgency.

Adopted

The Mayor ruled urgency.

(Shoebridge/Grieve)

19/23 Resolved:

- A. That the list of opportunity sites, as set out in Table 1 of the report to the Urban Planning Committee on 14 December 2009, be made available for public comment as part of the section 62 consultation for the preparation of the Woollahra Principal Local Environmental Plan.
- B. That the properties at 349-359 New South Head Road, Double Bay, and 5 7 Manning Road, Double Bay, be excluded from the list of opportunity sites referred to in part A.
- C. That in the section 62 consultation regarding the Edgecliff Centre, that consideration be given to commuter parking.
- D. That a report be prepared to the Urban Planning Committee on regularising development for the purpose of residential flat buildings which are currently subject to existing use rights.

Matter of Urgency Community & Environment Committee

Items with Recommendations from the Committee Meeting of Monday 14 December 2009 Submitted to the Council for Determination

Item No: R1 Recommendation to Council

Subject: Adoption of Alcohol-Free Zones for New Years Eve 2009

Author: Paul Fraser – Open Space & Recreation Planning

File No: 1031.G

Reason for Report: To recommend to Council the adoption of Alcohol – Free Zones on New

Years Eve 2009.

(Carmichael/Howe)

20/23 That in accordance with Council's Code of Meeting Practice, Item R1 of the Community and Environment Committee Meeting held on 14 December 2009 be brought forward as a Matter of Urgency.

Adopted

The Mayor ruled urgency.

(Carmichael/Howe)

21/23 Resolved:

- A. That in accordance with Section 644B of the Local Government Act 1993, selected roads in Darling Point as shown on the attached map (Annexure 1), be established as an Alcohol Free Zone, from 12.01am on 31 December 2009 to 12 Midday on 1 January 2010.
- B. That Council erect signage at the entrances to the Alcohol Free Zone and at intervals throughout the zone prohibiting the consumption of alcohol in the zone.

Notices of Motion

Item No: 1

From: Councillor Toni Zeltzer

Date: 9 December 2009

File No: 900.G

(Zeltzer/Edelman)

22/23 To investigate the inclusion of hanging flower pots on the new generation light poles on New South head Road through Double Bay.

Request for a short report on feasibility of including flower pots on the light poles and particularly the use of artificial flowers which can be replaced every 3-5 years rather then the natural ones which need watering and may produce water and soil runs and debris.

The report also consider whether the cost would be borne by general Council revenue or by the funds raised by the Double Bay Partnership.

Adopted

Item No: 2

From: Councillor David Shoebridge

Date: 10 December 2009

File No: 900.G

(Shoebridge/Wynne)

That Woollahra Council adopts a policy of only using eggs sourced from certified free range producers. This policy will include but not be limited to the following situations:

- All future catering arrangements will only be made with caterers who can guarantee that they use free range eggs.
- The use of free range eggs be stipulated in any future tenders or contracts relating to the supply of food in which Woollahra Council is a party.
- Where there is no option but to source food from a vendor who doesn't use free range eggs, 'No eggs" will be the Council's preferred option.

That Woollahra Council publicise this policy on its website and that the General Manager write directly to all known suppliers of food products to Council notifying them of the new policy position.

That Woollahra Council applaud other Woollahra businesses, organizations and households who adopt a similar policy.

Lost

Note: A Division was called by Councillors Boskovitz and Petrie

For the Motion Against the Motion

Councillor Wynne
Councillor Boskovitz
Councillor Young
Councillor Cavanagh
Councillor Jarnason
Councillor Medcraft
Councillor Shoebridge
Councillor Grieve
Councillor Edelman
Councillor Plater
Councillor Carmichael

Councillor Howe
Councillor Petrie

5/9

Note: Councillor Zeltzer not present at time of vote.

Item No:

From: Councillors Greg Medcraft and Mayor Andrew Petrie

Date: 10 December 2009

File No: 900.G

(Medcraft/Petrie)

23/23 That a report be made to the appropriate committee on developing a vision and master plan for William Street, Paddington.

Adopted

Questions Without Notice Tabled Answers

Item No: 11

Subject: Questions Without Notice

Author: Gary James, General Manager

File No: 467.G/Q01

Reason for Report: To provide a response to Questions without Notice from Council Meeting of

30 November 2009 and for Councillors to ask Questions without Notice in

accordance with Council's Code of Meeting Practice.

Motion moved by Councillor Boskovitz Seconded by Councillor Carmichael

24/23 That the responses to previous Questions without Notice be noted.

Adopted

The following questions were asked:-

Councillor Boskovitz asking:

Could the Mayor please write to the National Parks and Wildlife and enquire on the following issues:

- i. why they are doing bush regeneration along the walk up to the Hornby Lighthouse which has blocked a huge amount of views out to the water and other iconic Sydney built form features.
- ii. on the possibility of making Lady Jane beach available to the wider community and take it off the nude beach list.

Mayor in response:

Part ii is clearly a Notice of Motion.

Councillor Boskovitz in further response:

I will move a Notice of Motion in relation to Lady Jane Beach, to the first Council meeting in the New Year.

Mayor in further response:

I will provide some letters I have written to the Police on the issue.

Councillor Boskovitz asking:

The condition of the road on the corner of Girilang Avenue and New South Head Road, Vaucluse is
terrible and is unbecoming of our municipality. Could this be looked at and fixed immediately.

terrible and is unbecoming of our municipanty. Could this be looked at and fixed miniculatery.		
Director Technical Services in response:		
That will be a Councillor request.		
There being no further business the meeting concl	uded at 9.20pm.	
1 0	922 inclusive are the Minutes of the Ordinary on 14 December 2009 and confirmed by Council il on 8 February 2009 as correct.	
Company Management		
General Manager	Mayor	